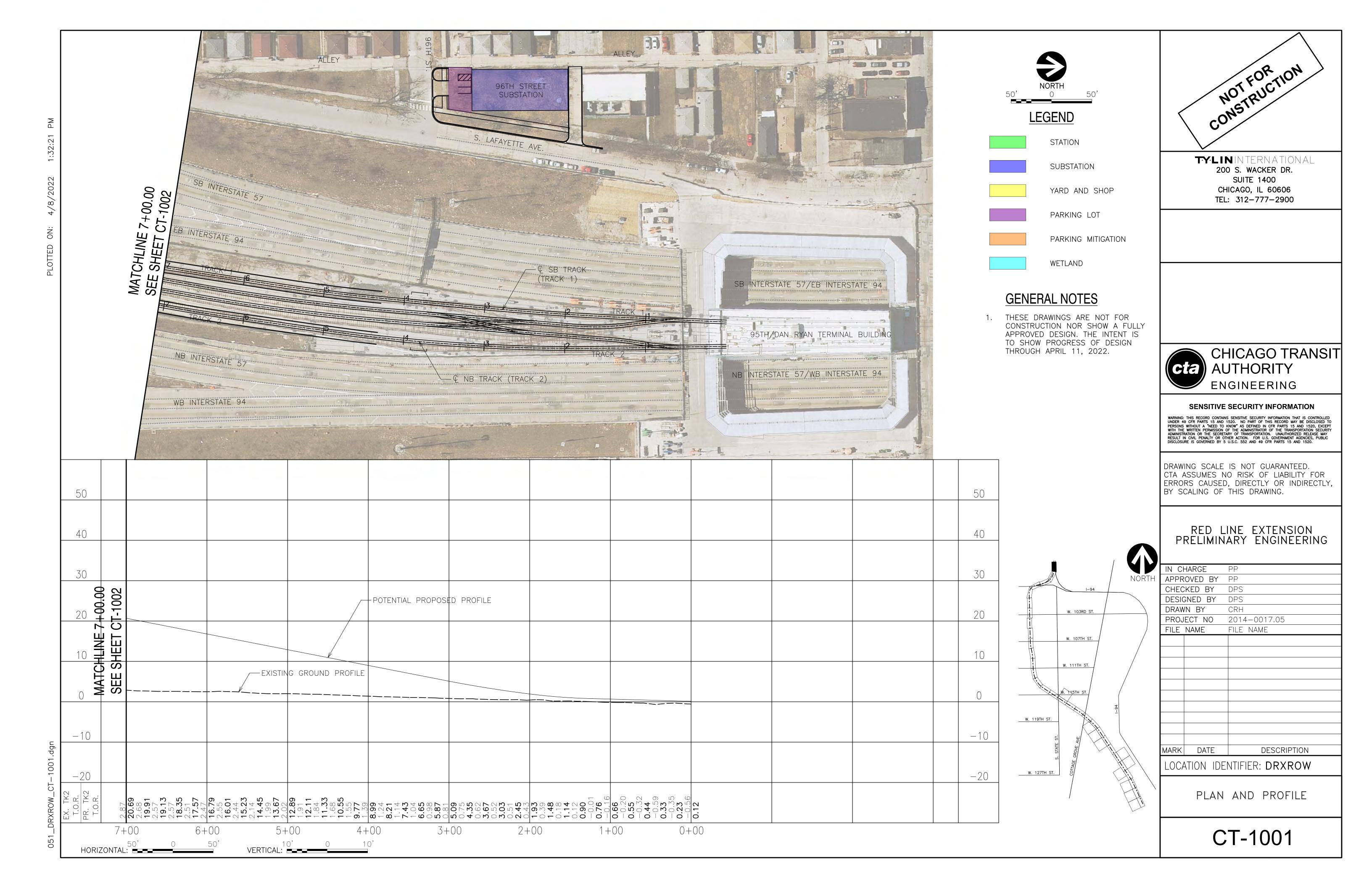



Appendix F

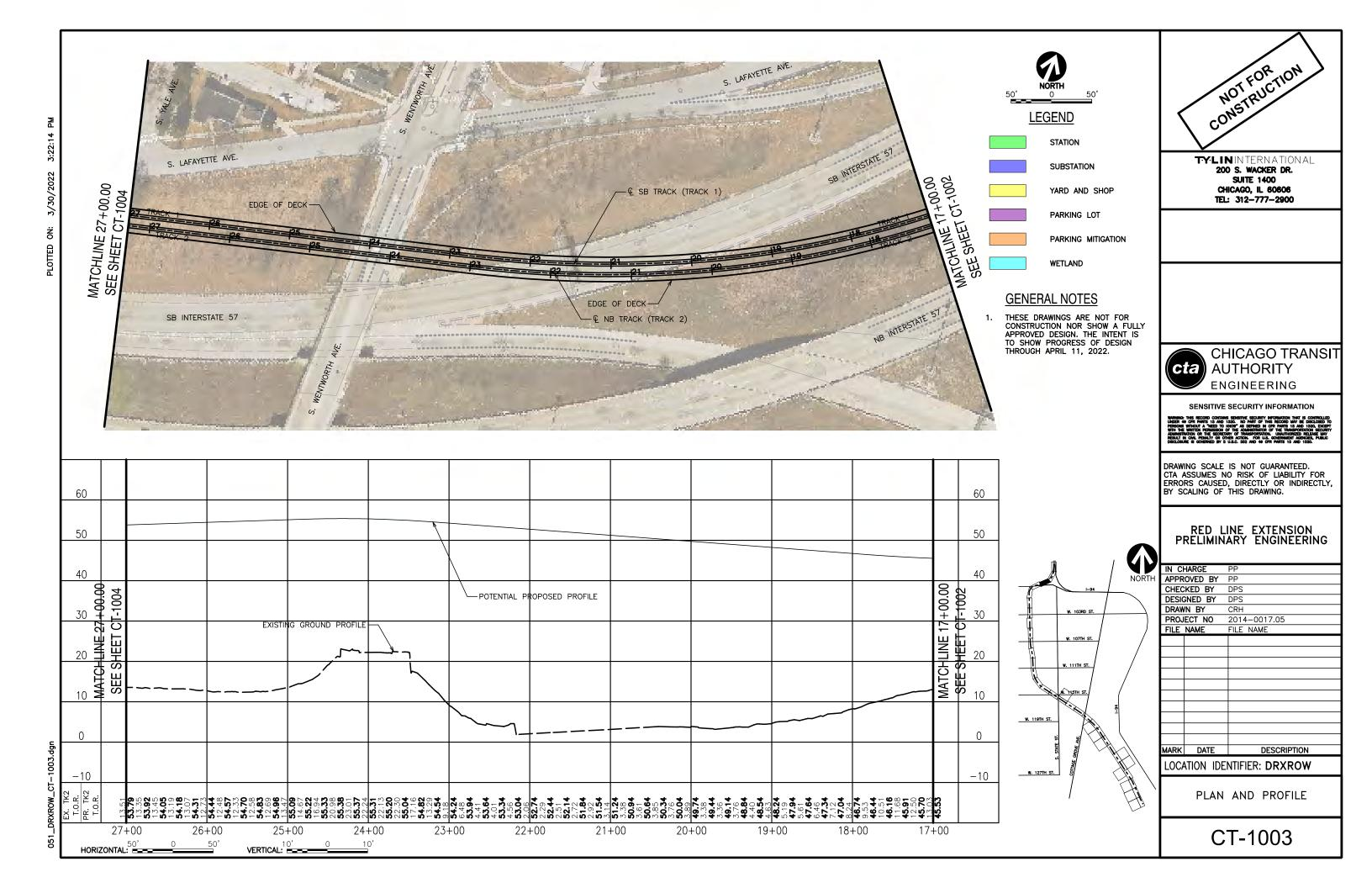
Plans and Profiles

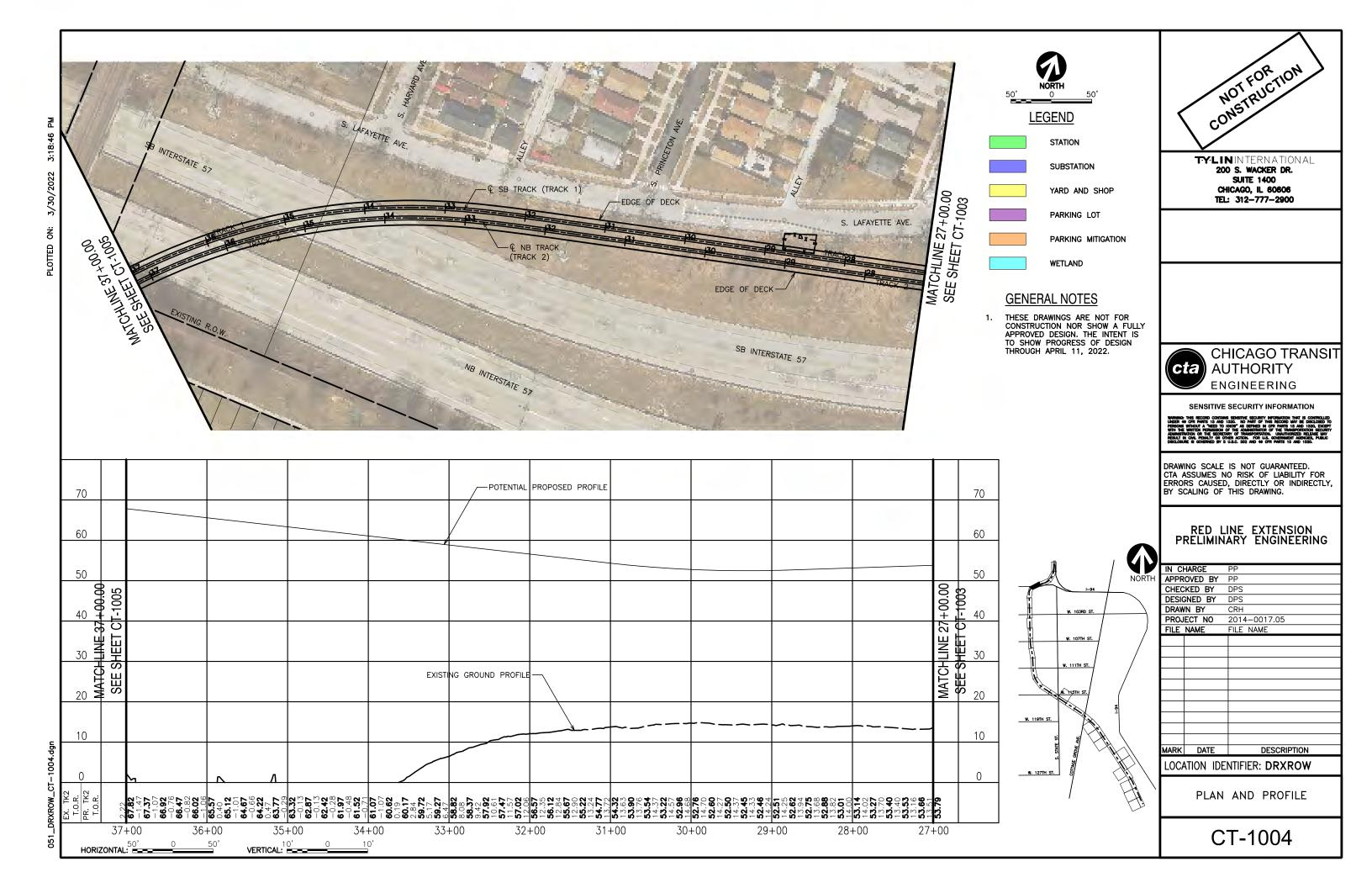
• Final EIS Plans and Profiles, July 2022

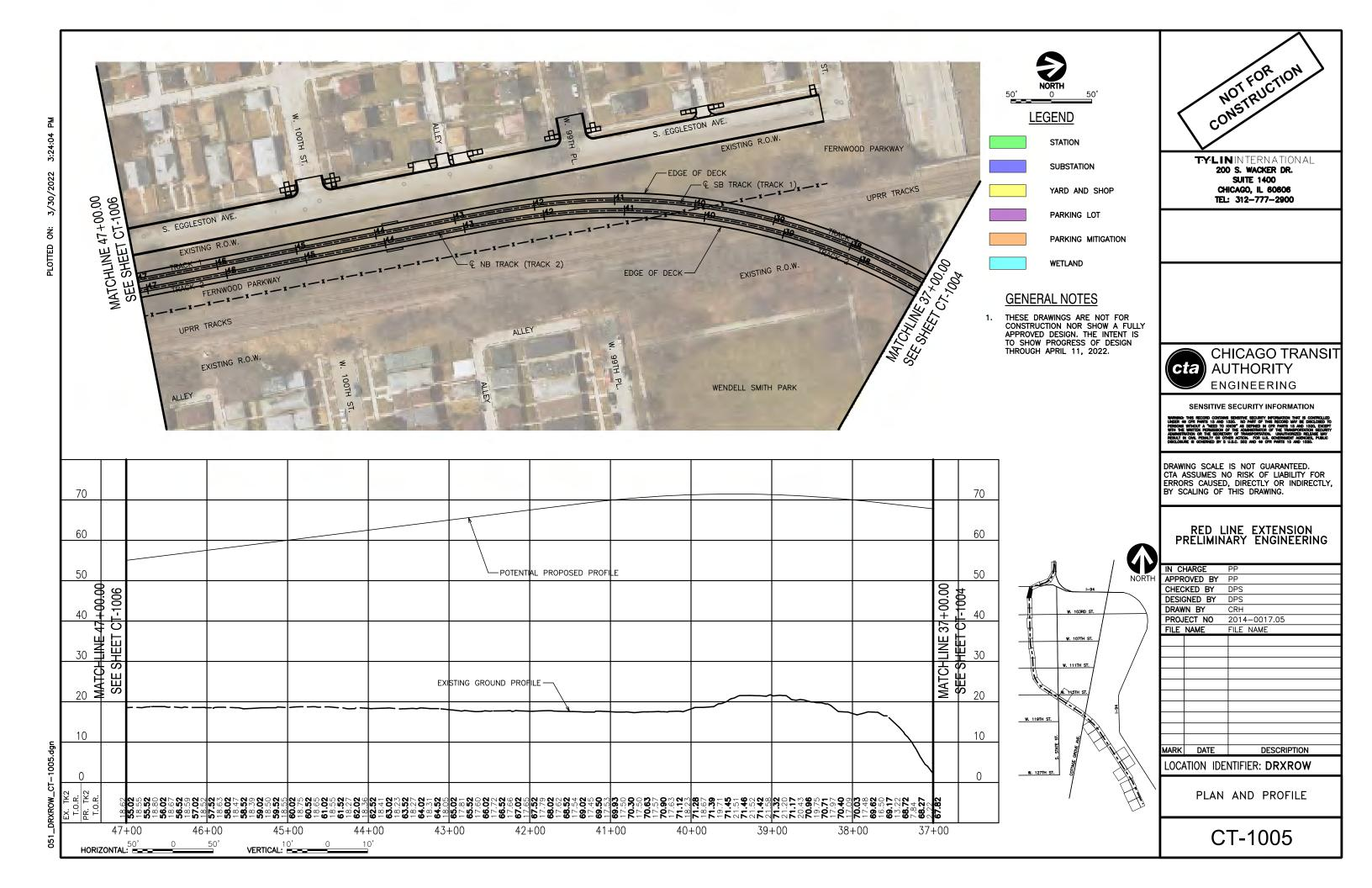


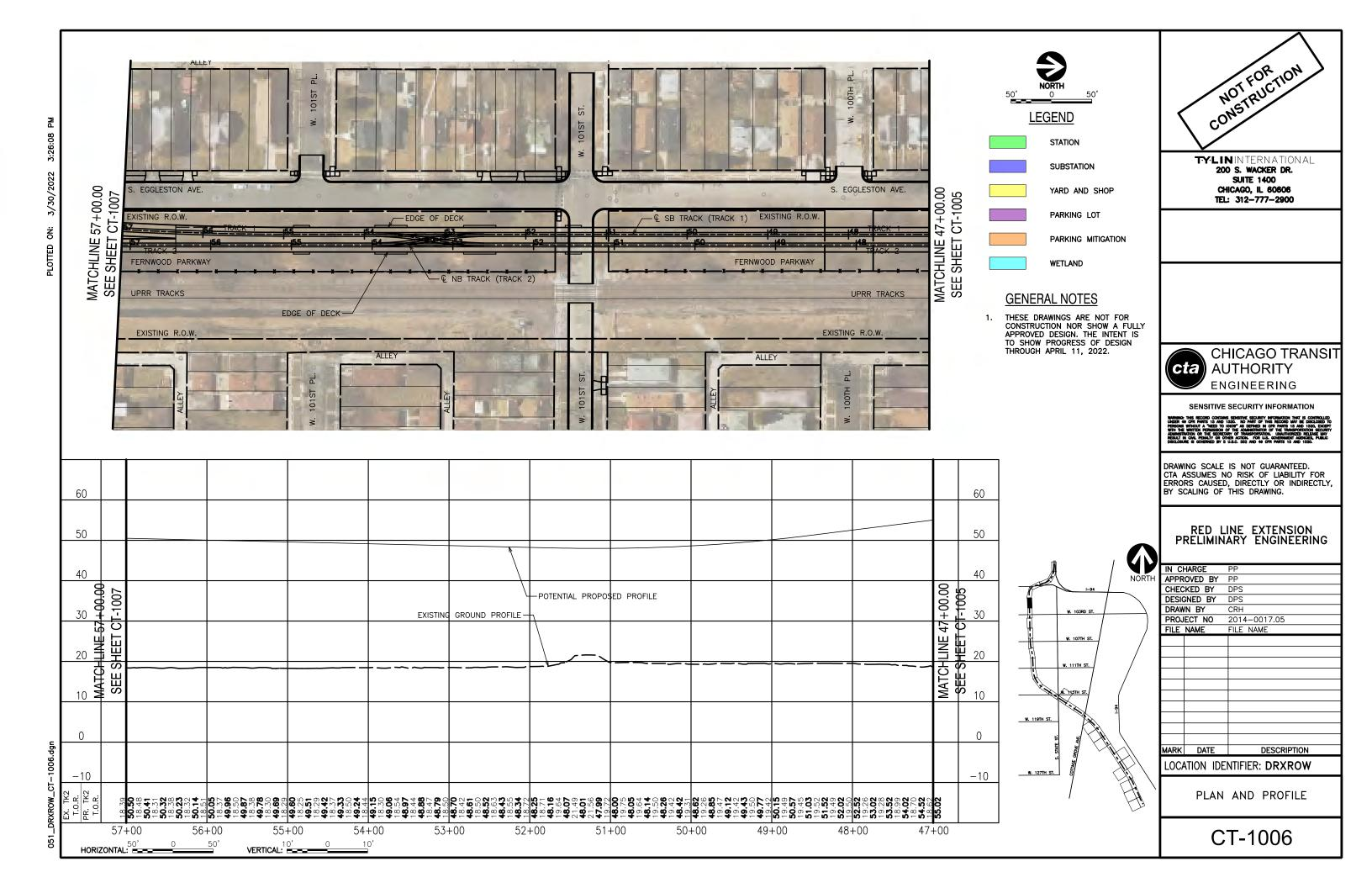


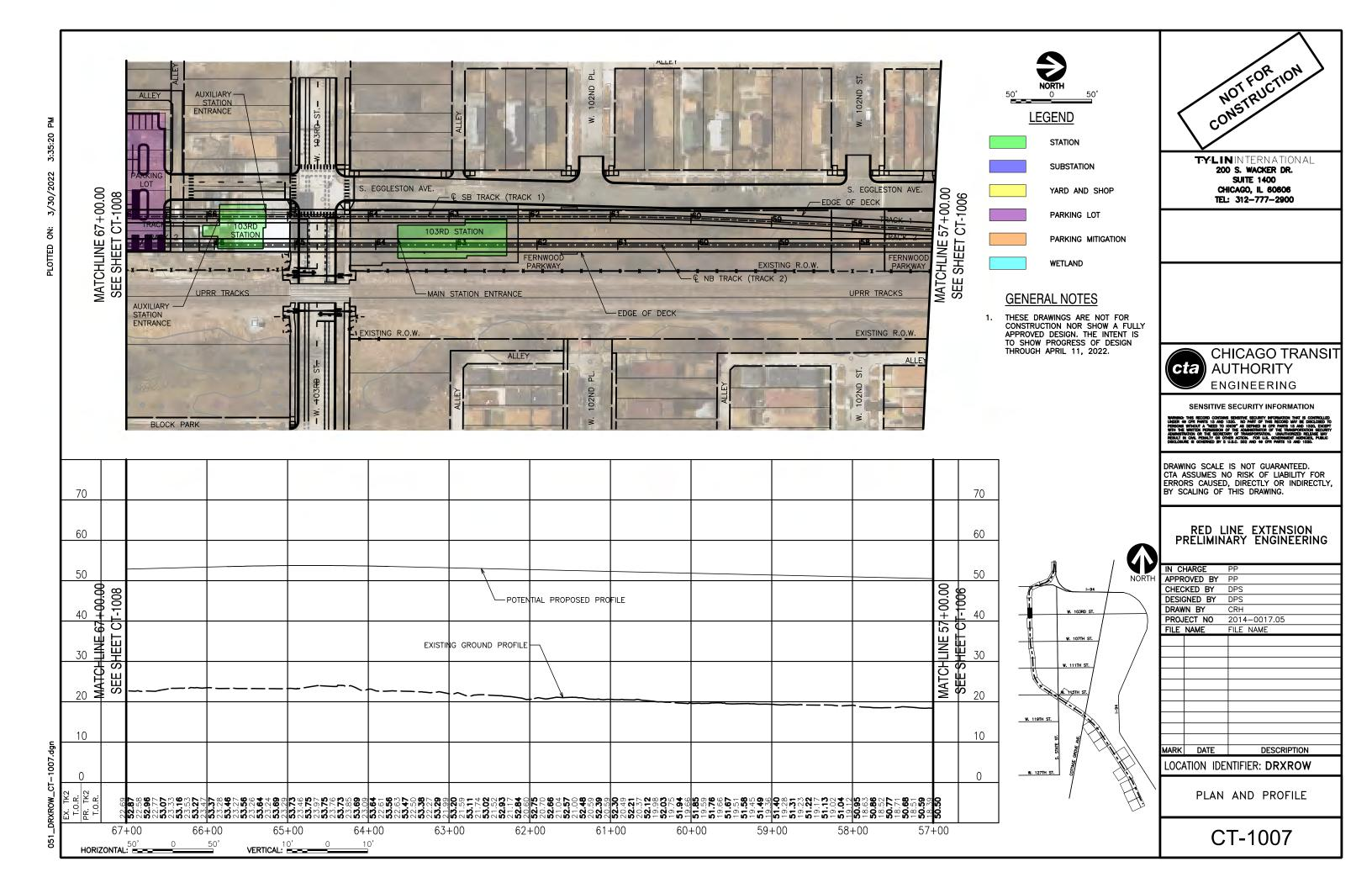


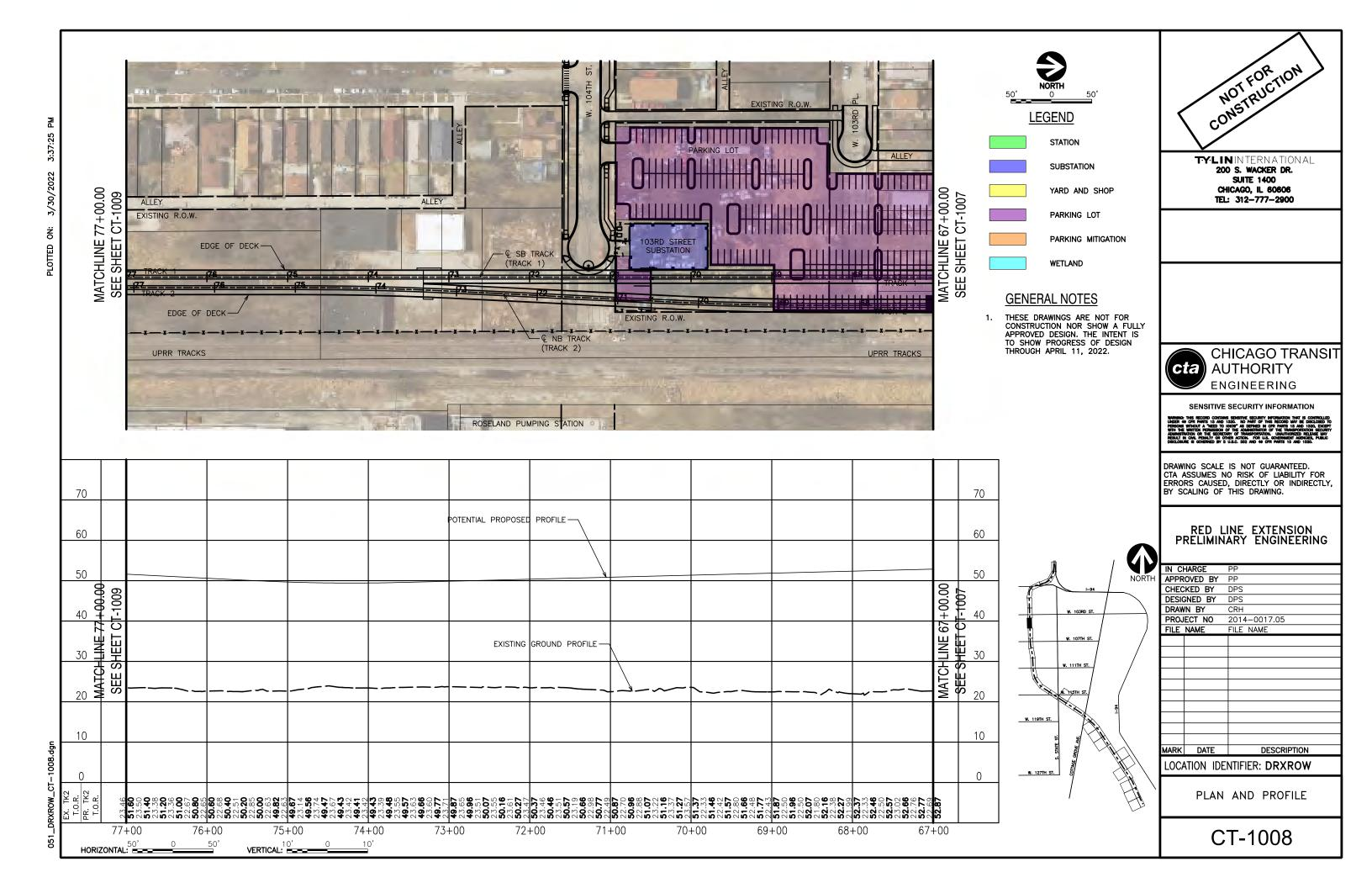


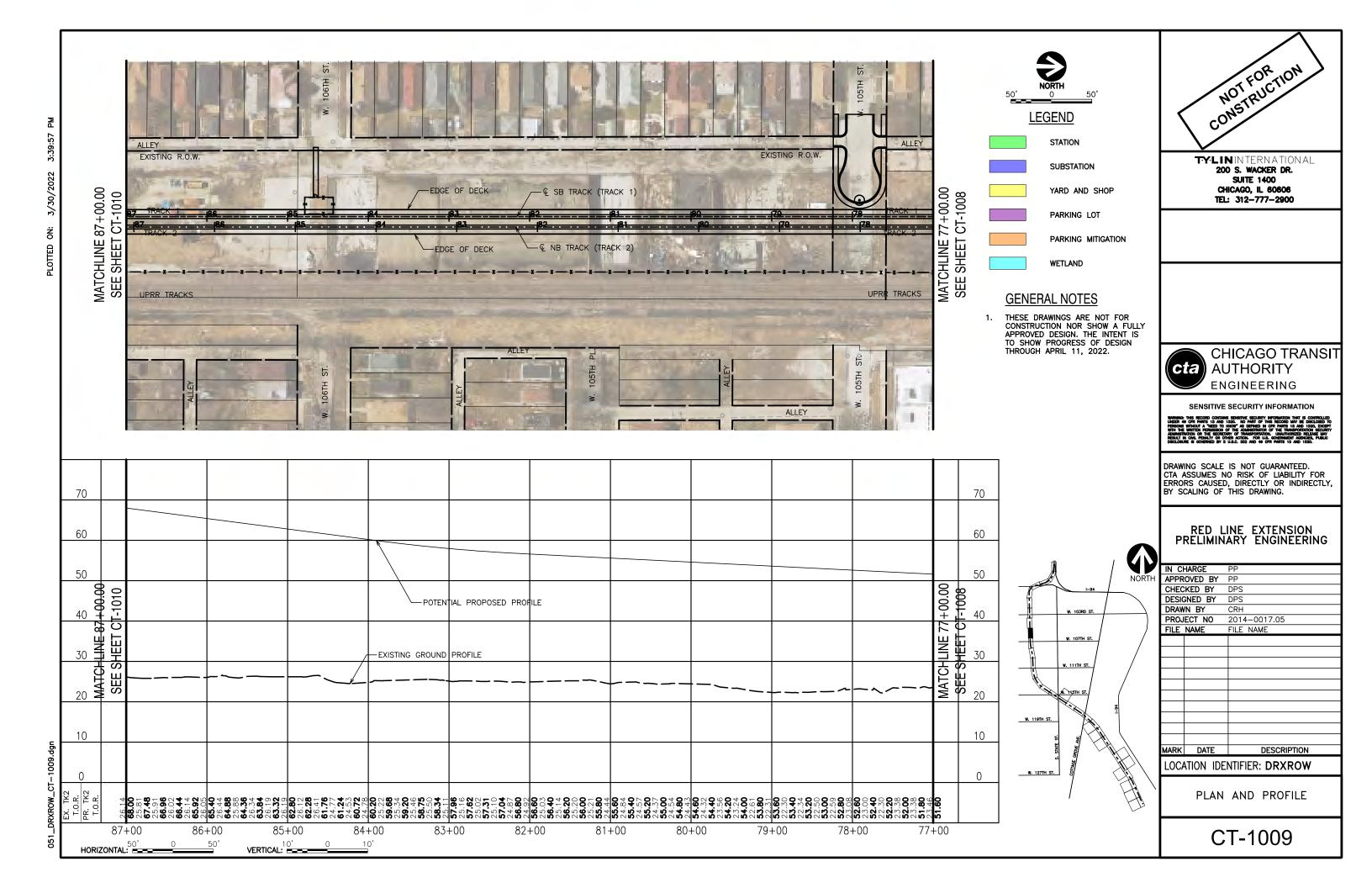


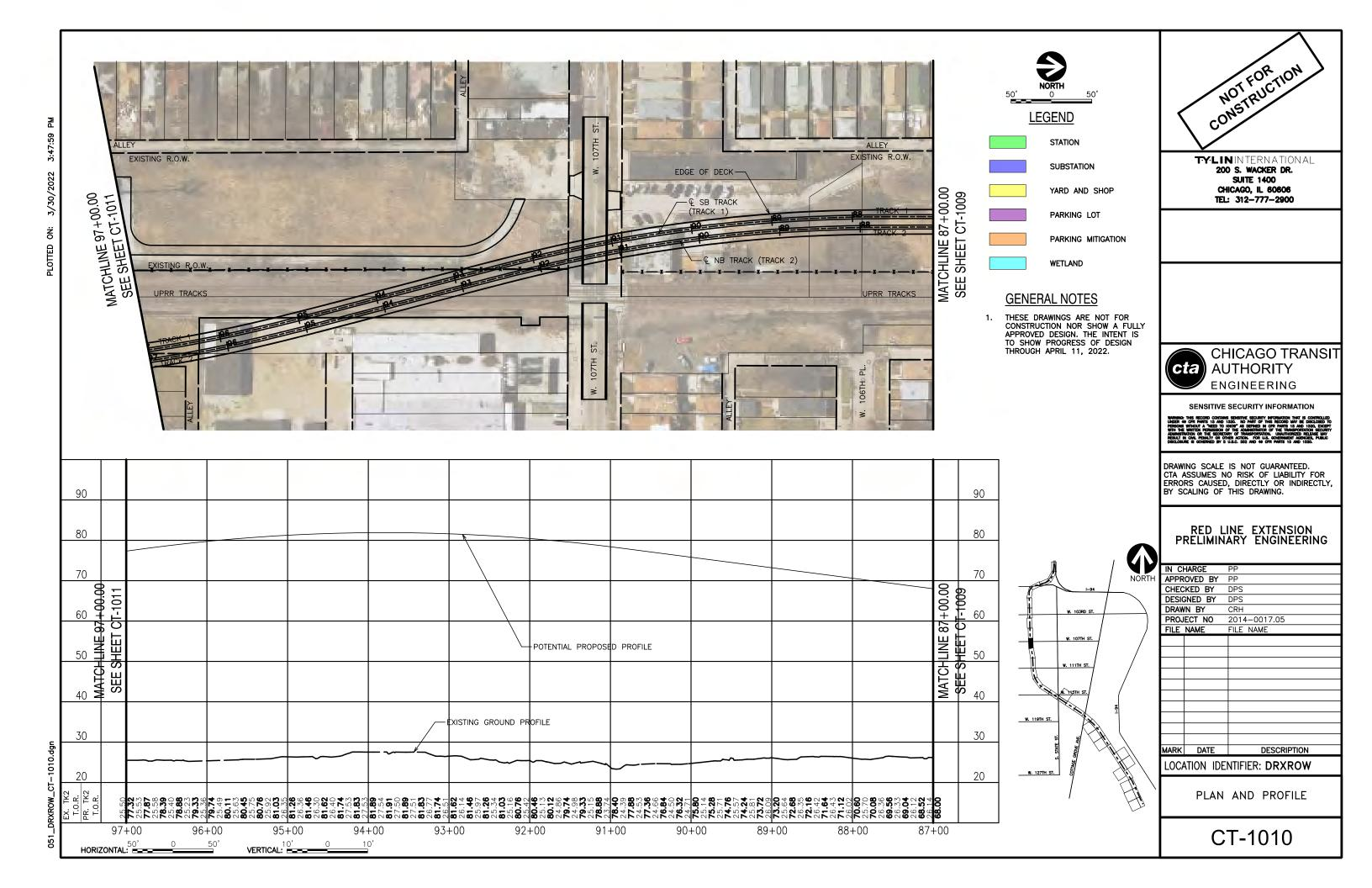


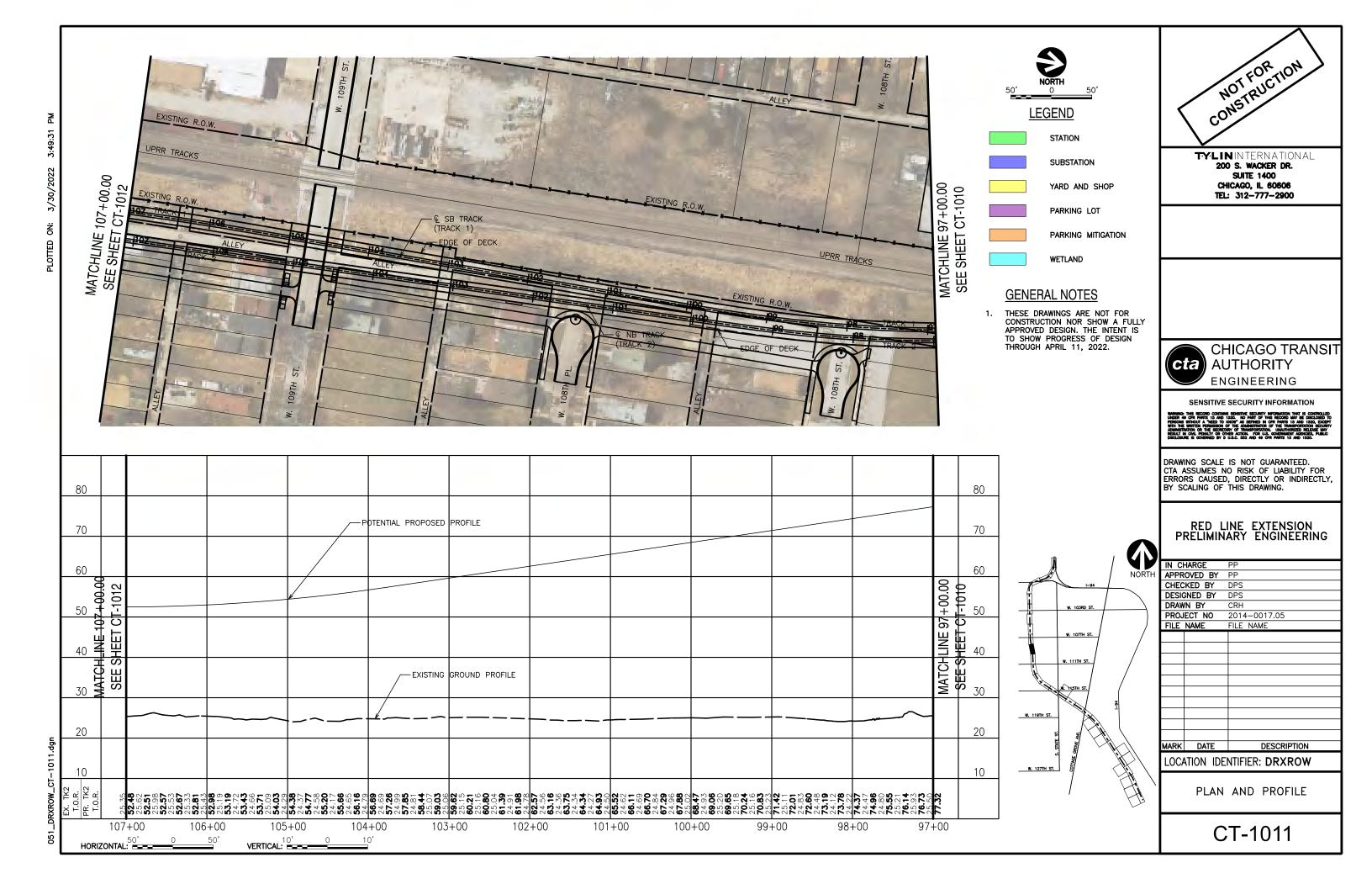


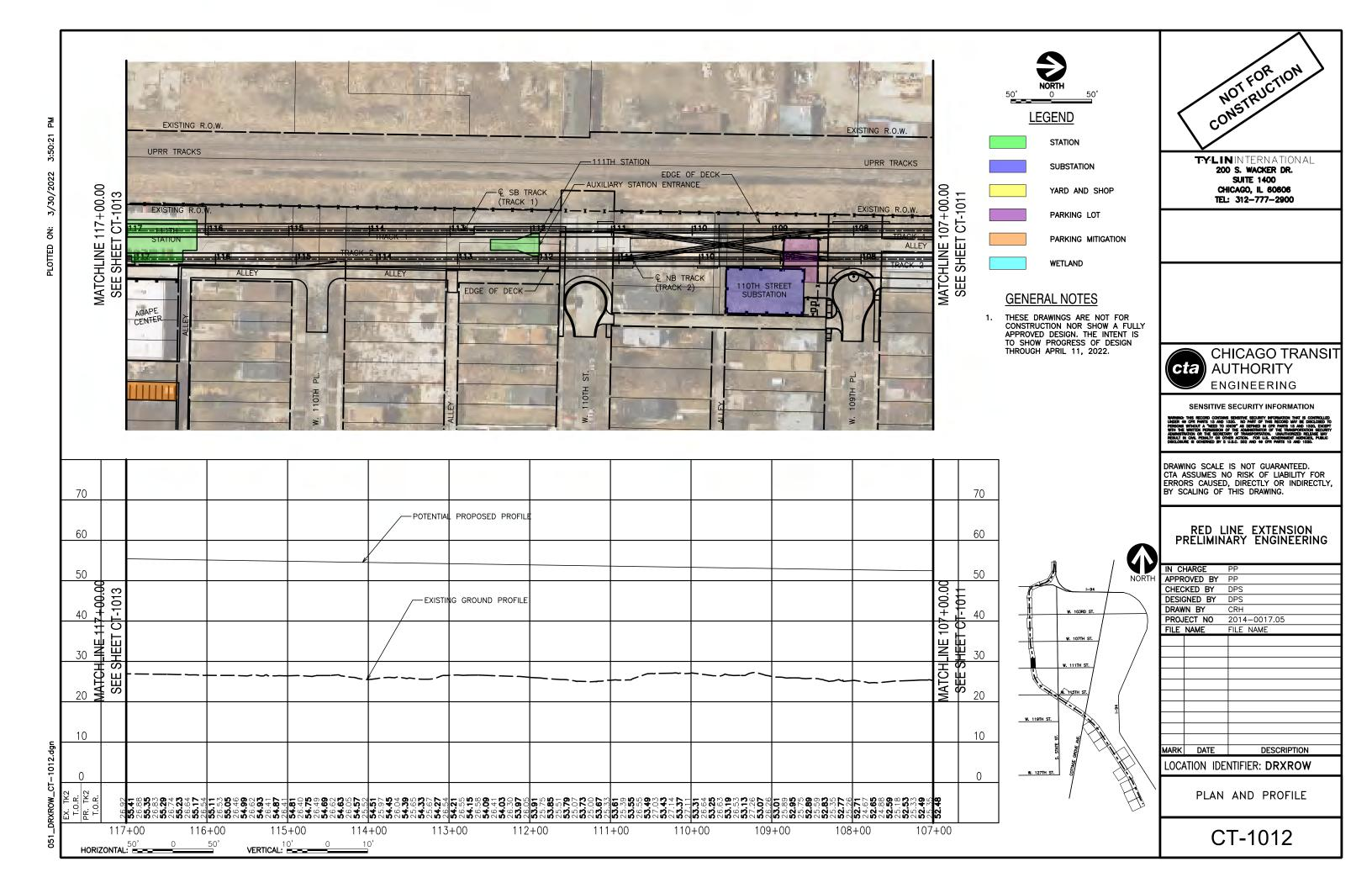


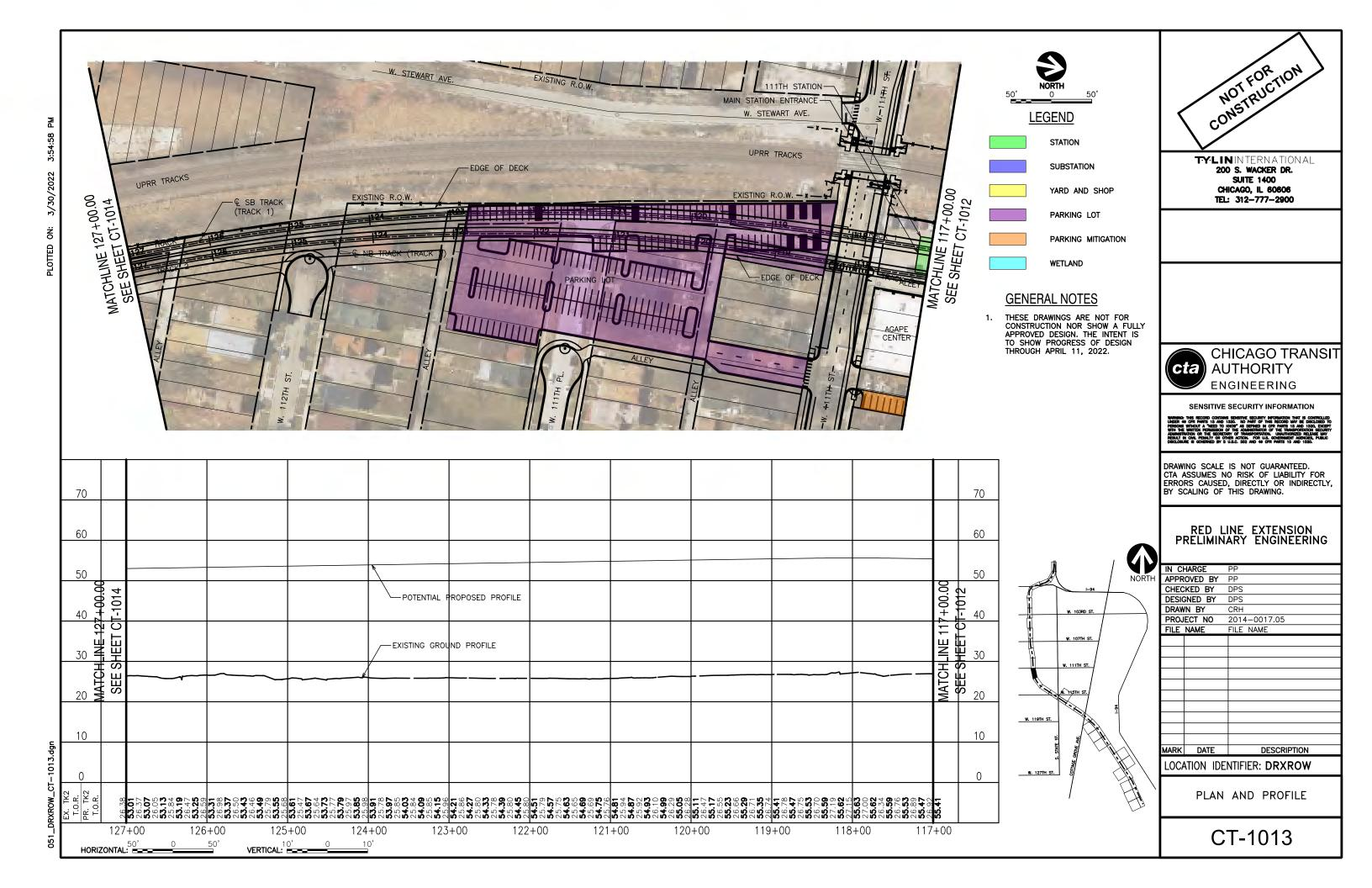


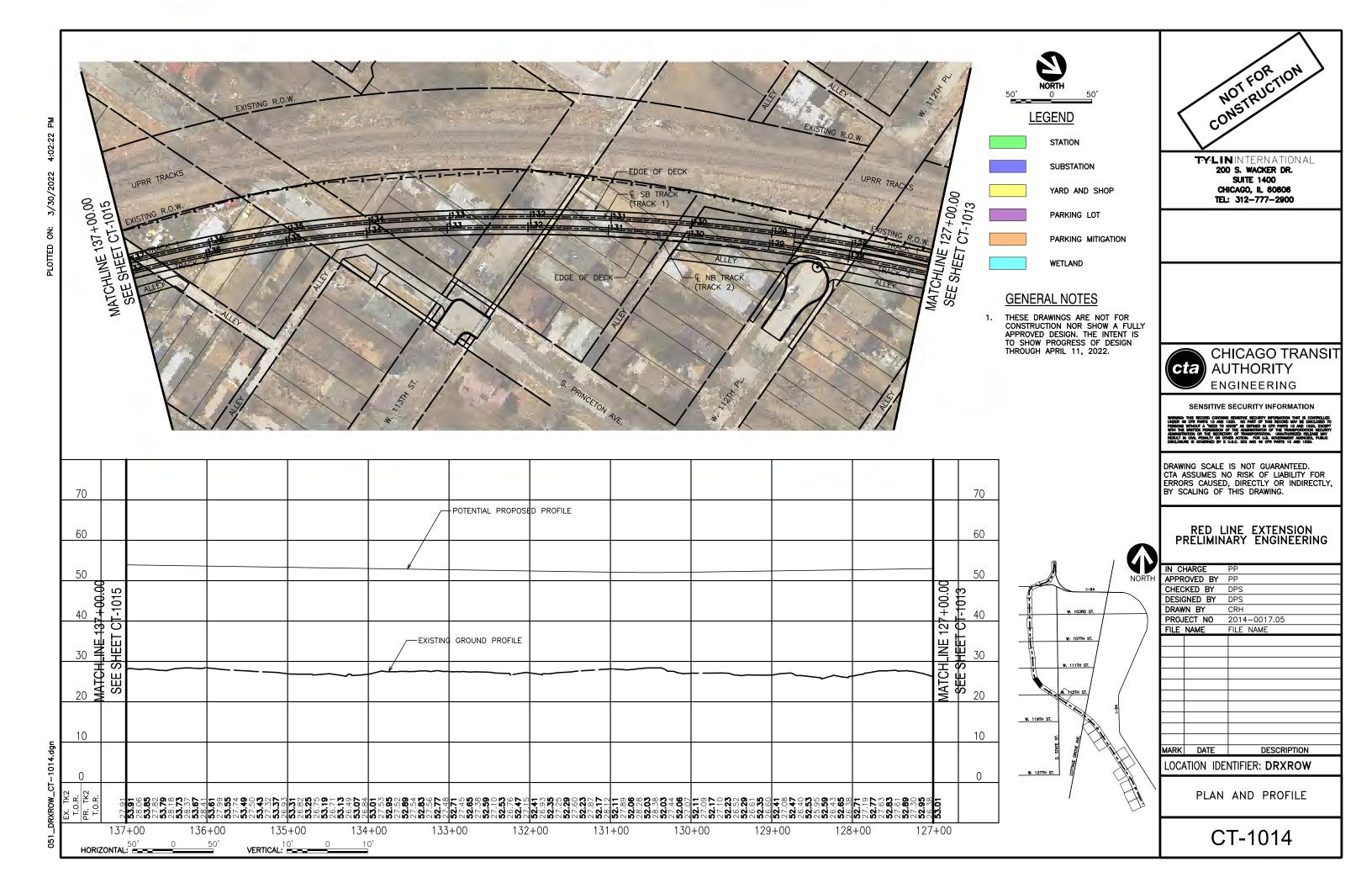


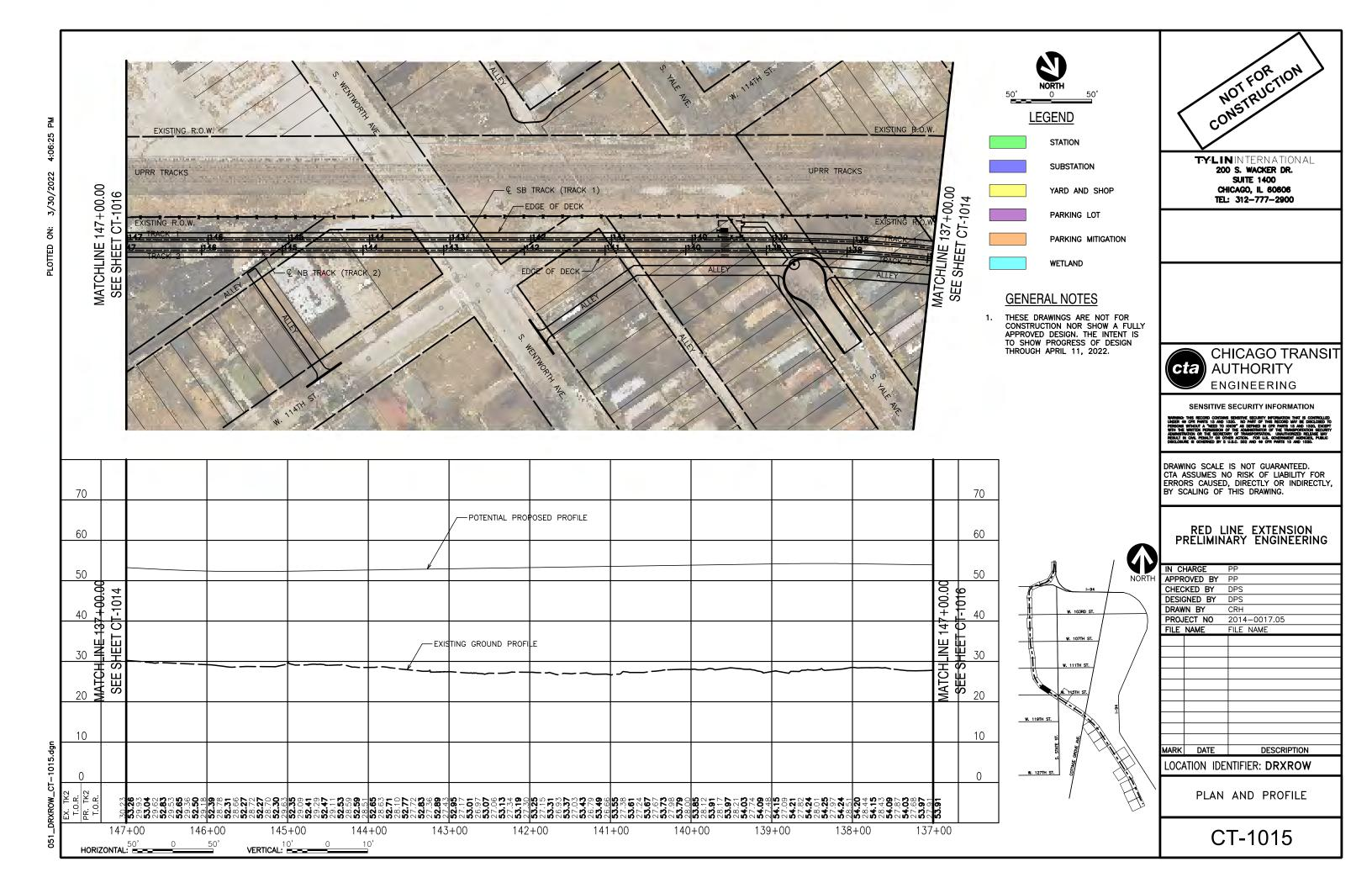


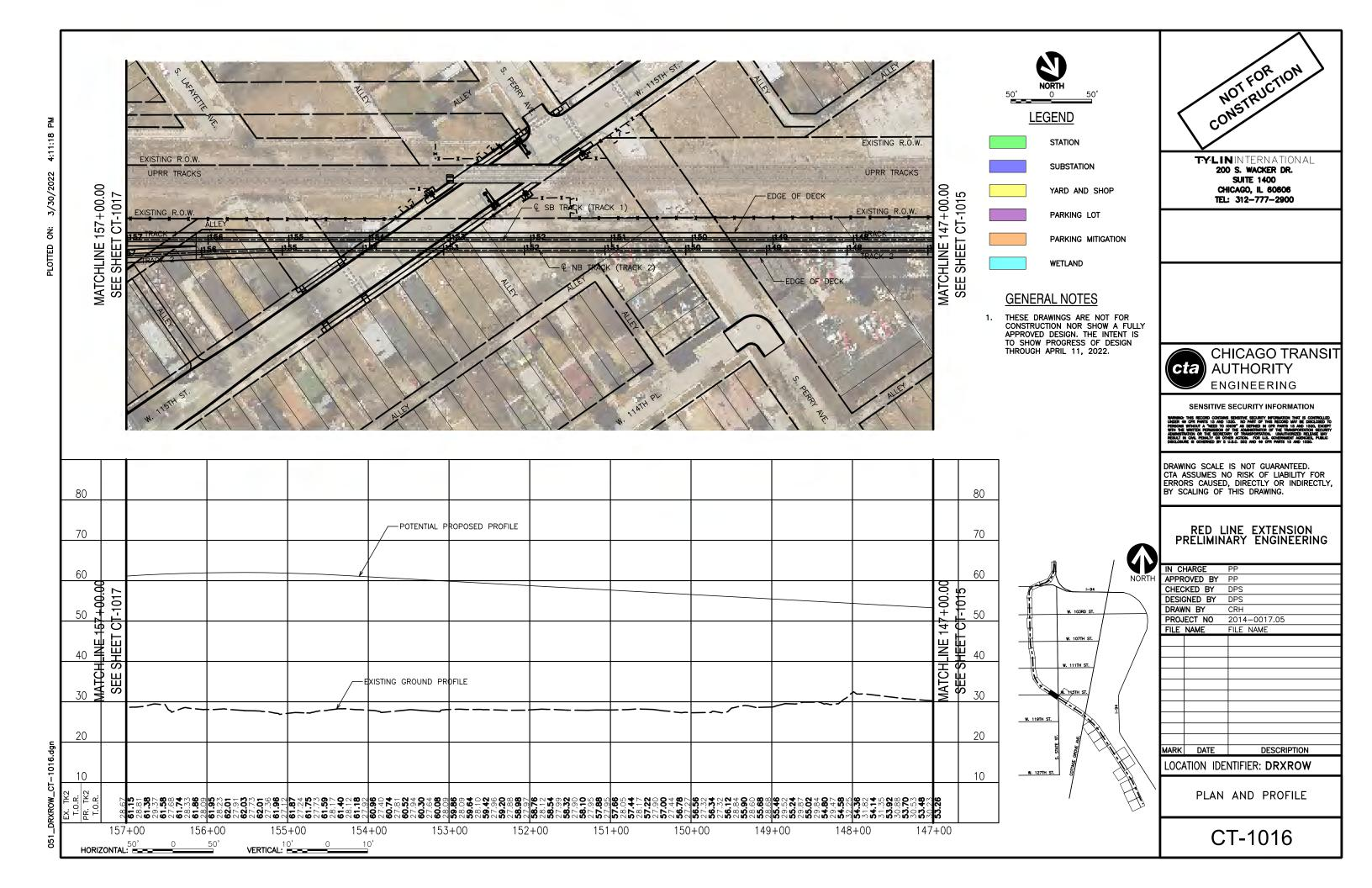


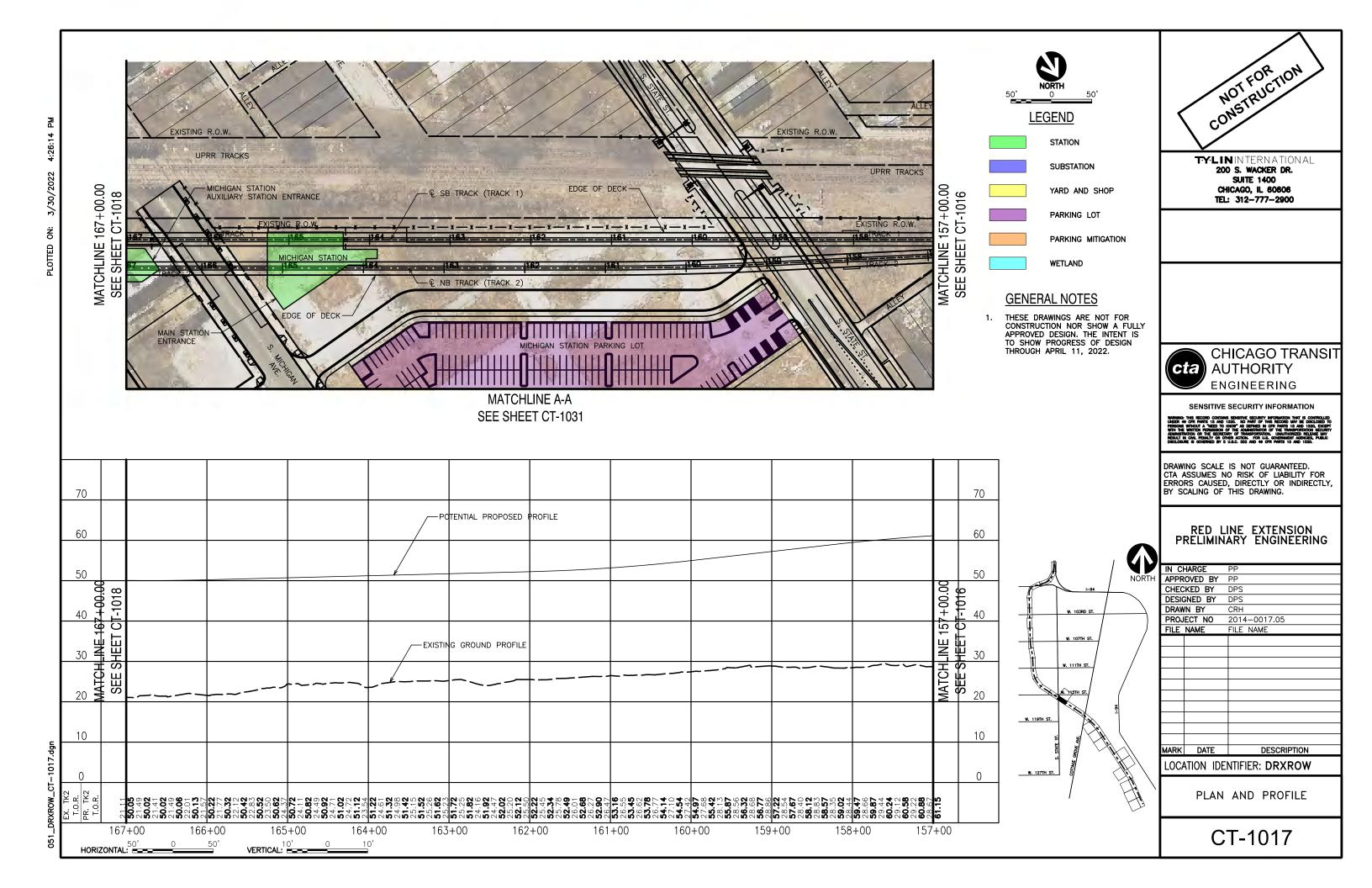


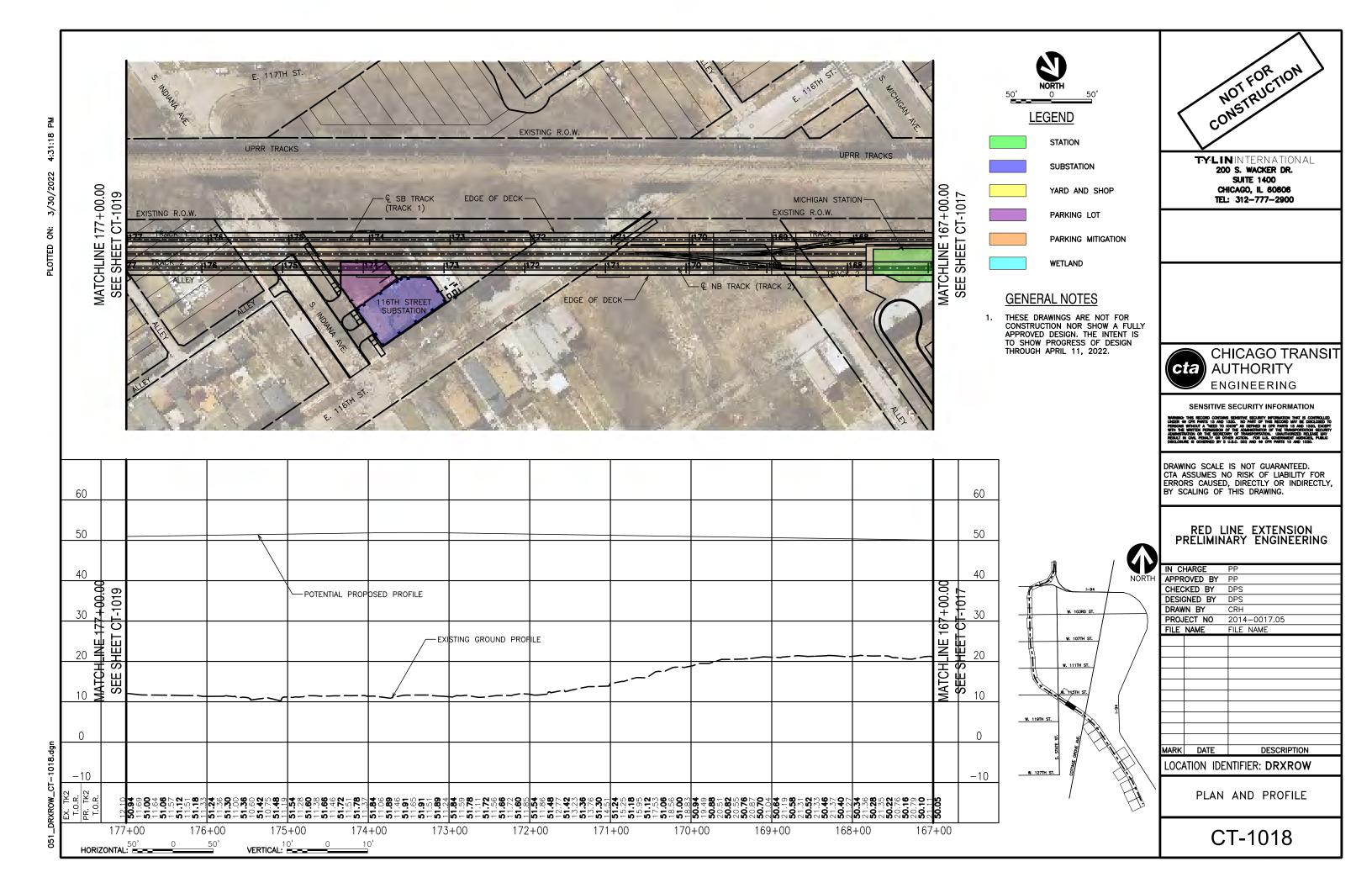


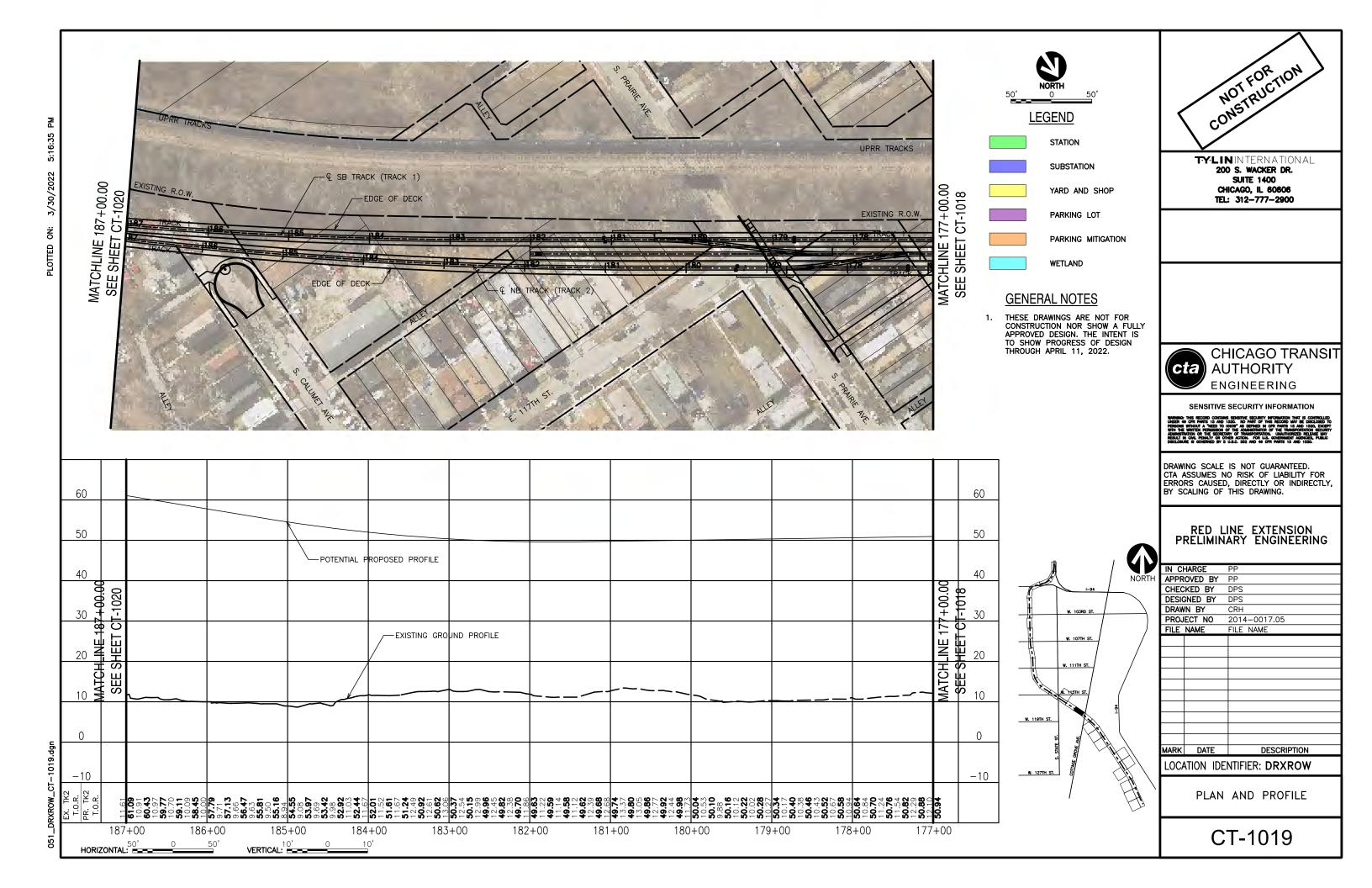


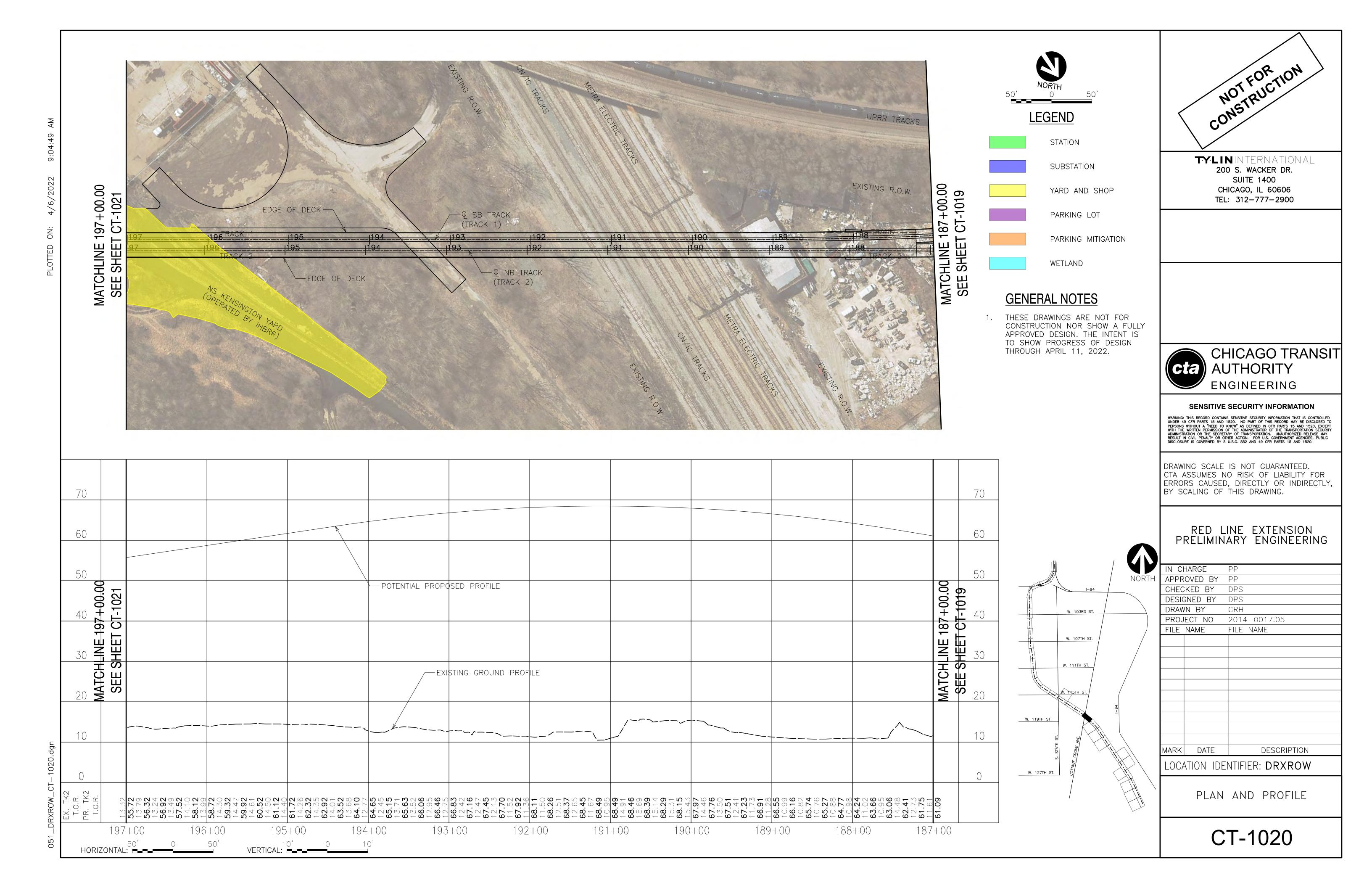


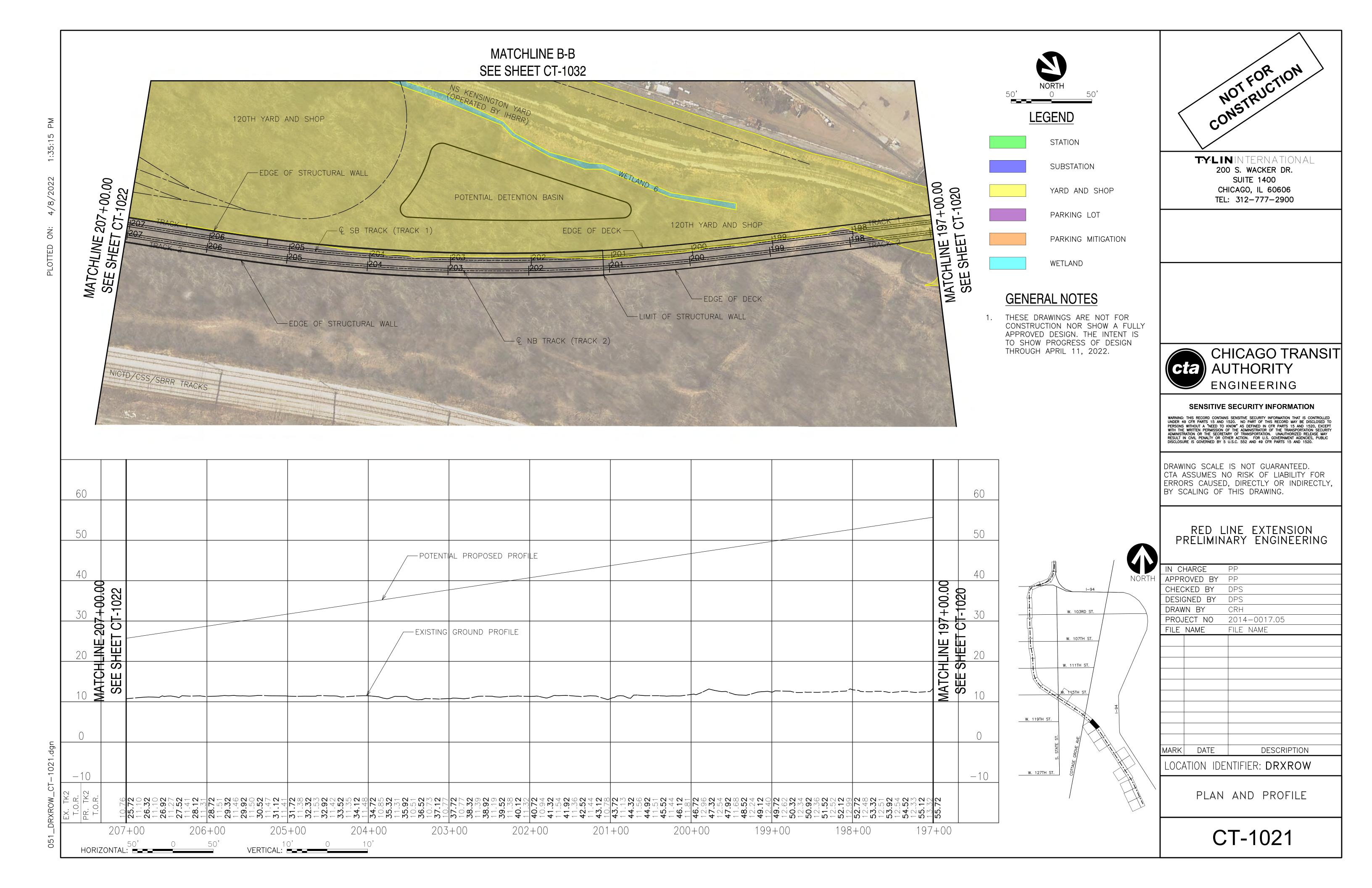


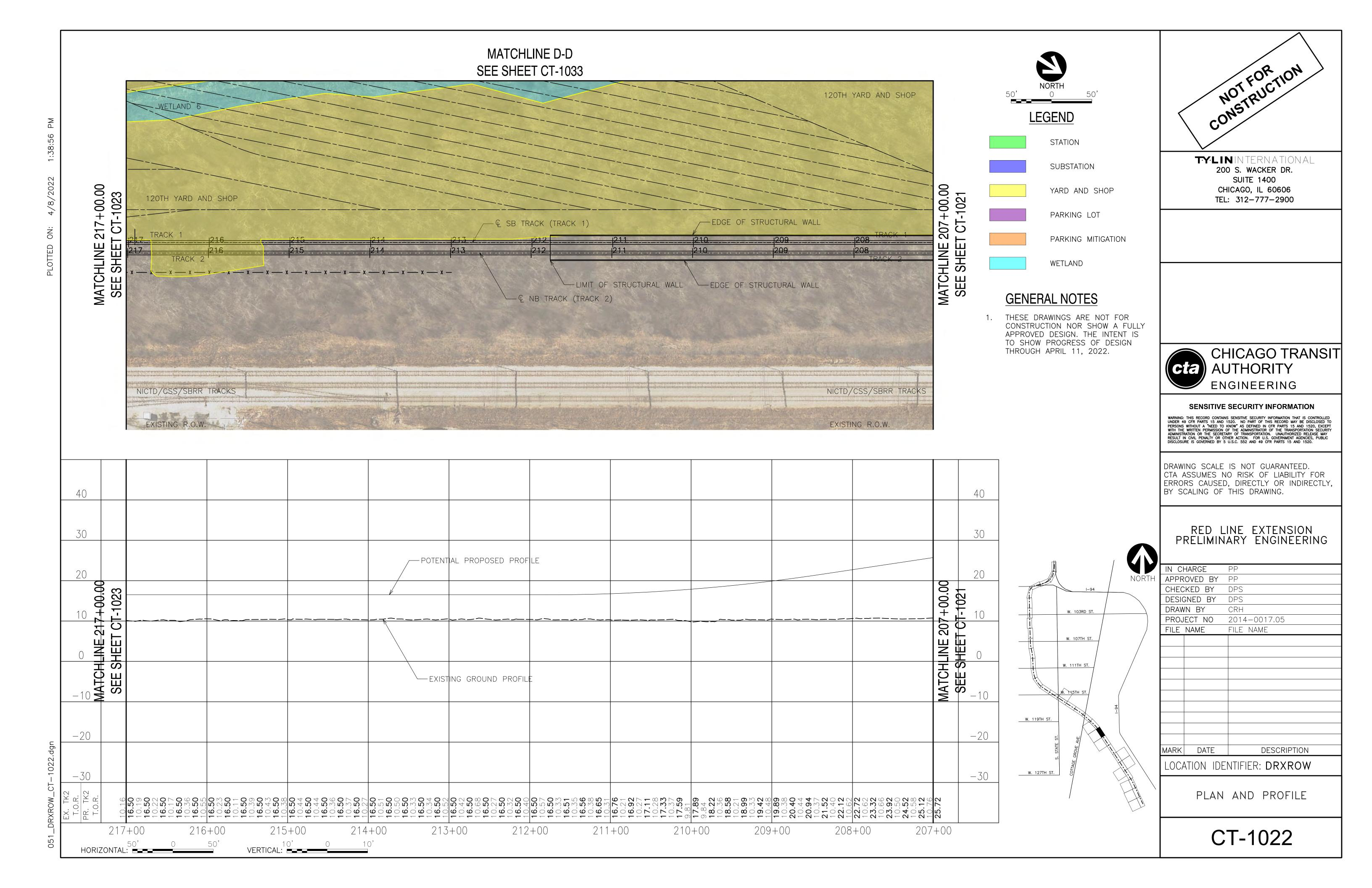





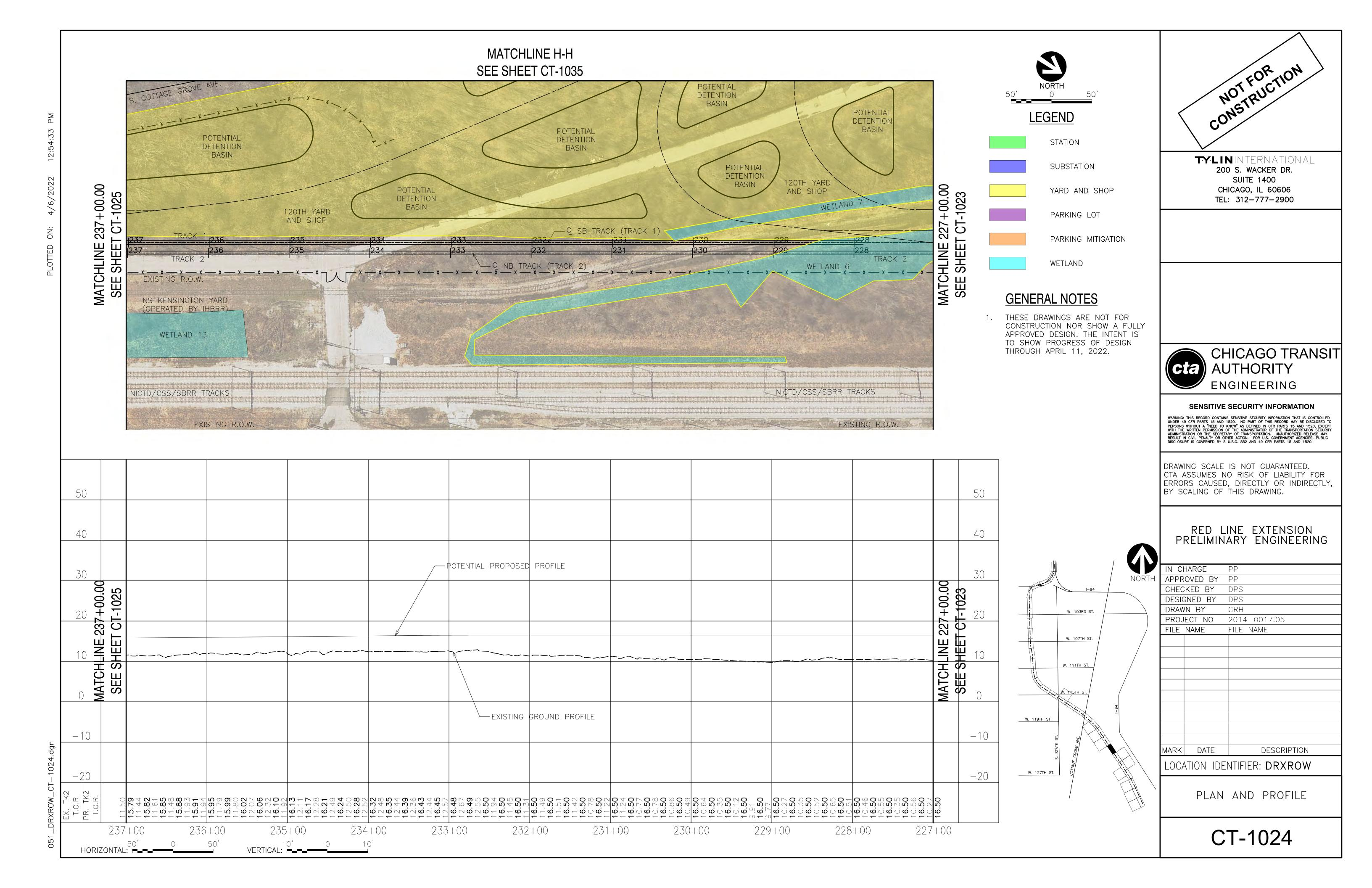


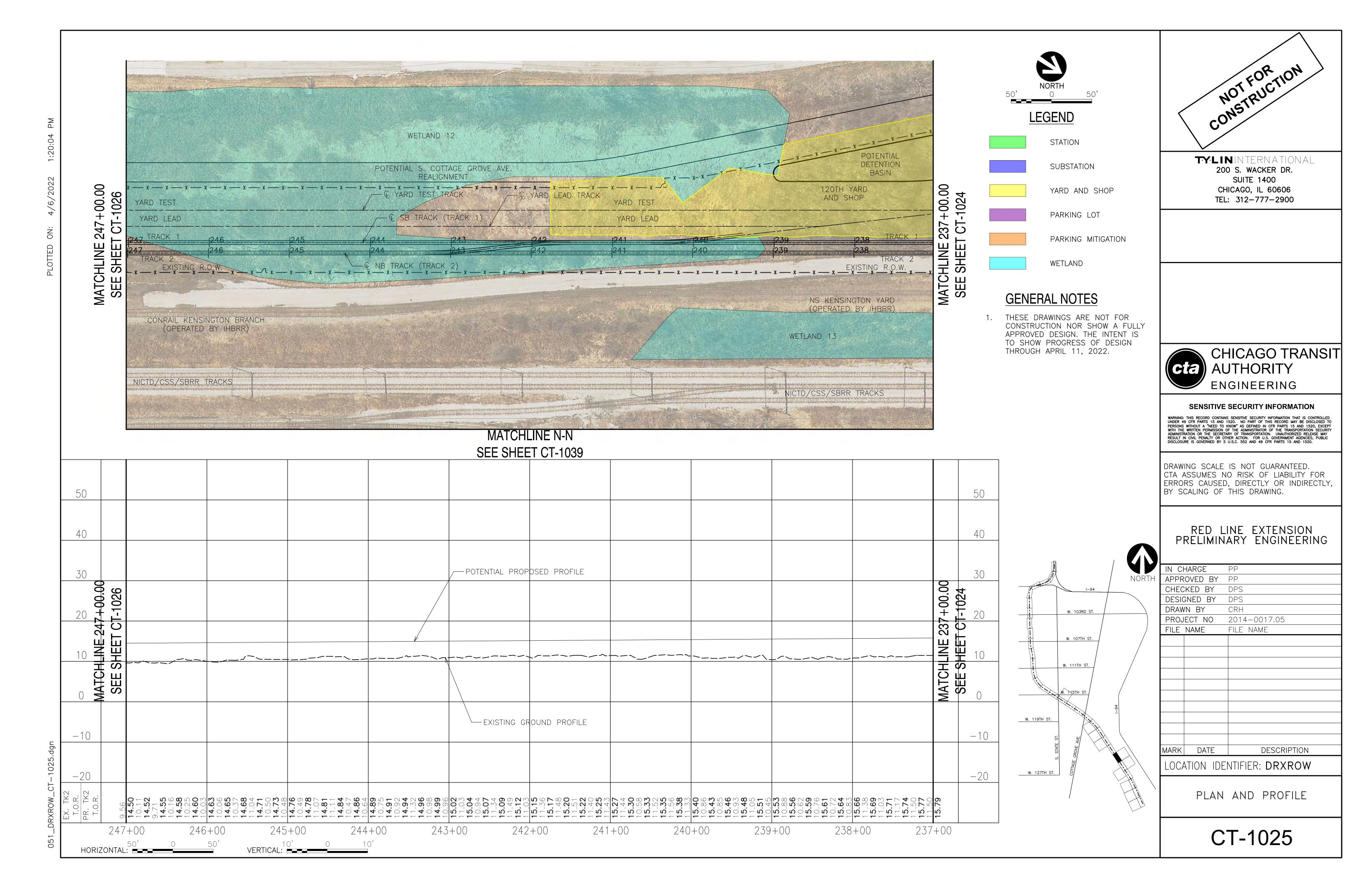


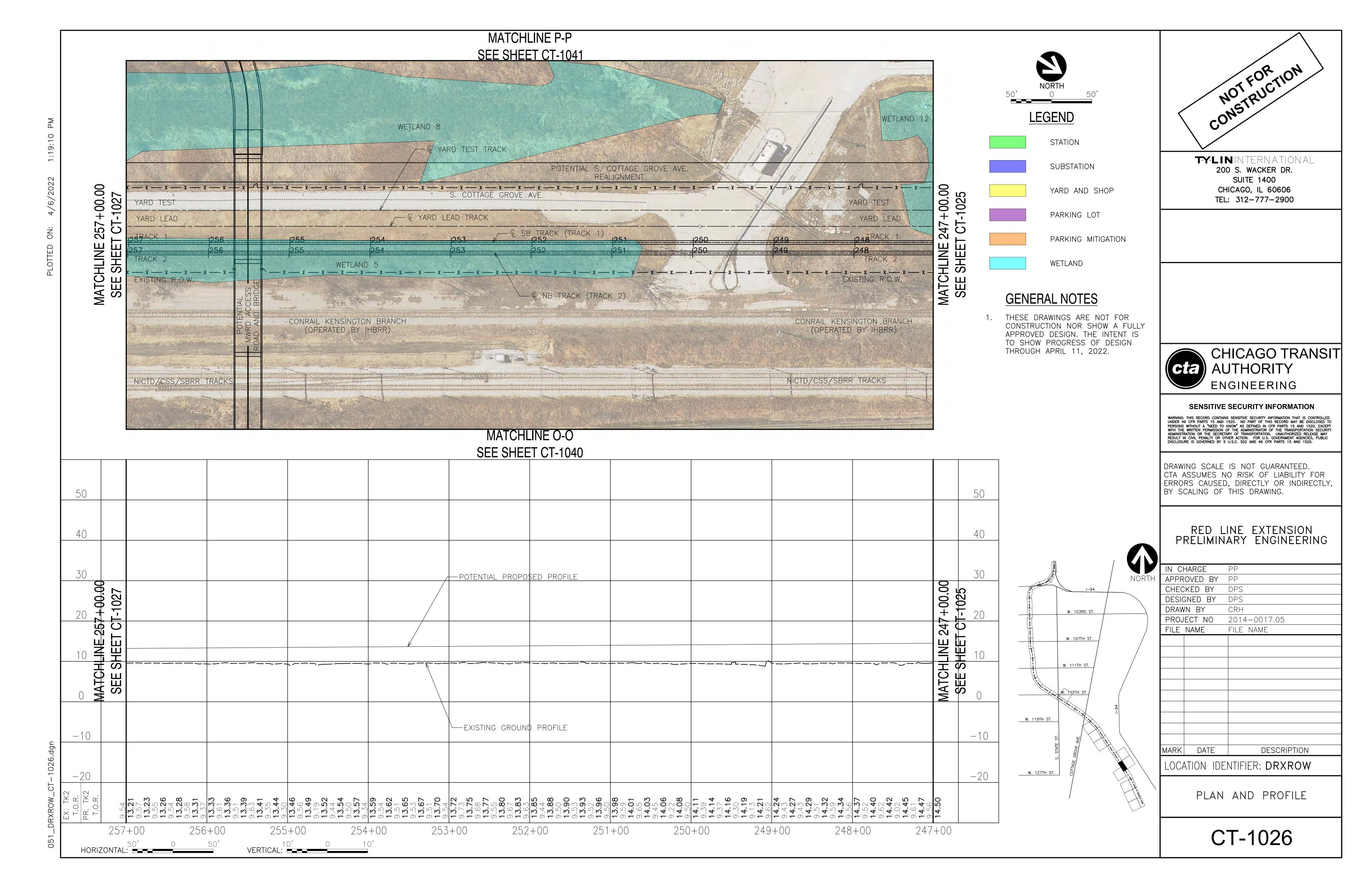













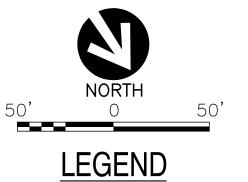




IN CHARGE	PP	
APPROVED BY	PP	
CHECKED BY	DPS	
DESIGNED BY	DPS	
DRAWN BY	CRH	
PROJECT NO	2014-0017.05	
FILE NAME	FILE NAME	
MARK DATE	DESCRIPTION	
LOCATION IDENTIFIER: DRXROW		

MATCHLINE A-A SEE SHEET CT-1017






STATION

SUBSTATION



PARKING LOT

YARD AND SHOP



PARKING MITIGATION



GENERAL NOTES

1. THESE DRAWINGS ARE NOT FOR CONSTRUCTION NOR SHOW A FULLY APPROVED DESIGN. THE INTENT IS TO SHOW PROGRESS OF DESIGN THROUGH MAY 21, 2021.



TY:LININTERNATIONAL 200 S. WACKER DR. SUITE 1400 CHICAGO, IL 60606 TEL: 312-777-2900

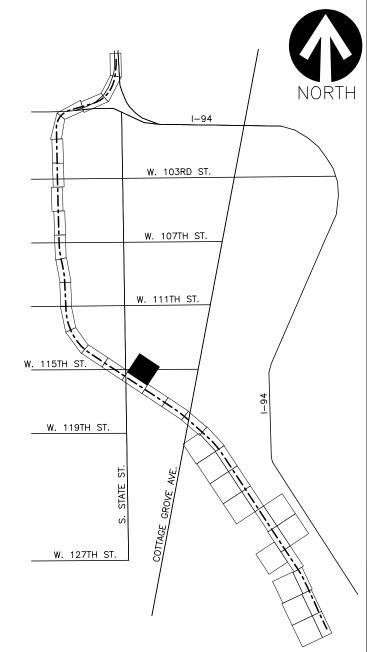


SENSITIVE SECURITY INFORMATION

WARNING: THIS RECORD CONTAINS SENSITIVE SECURITY INFORMATION THAT IS CONTROLLED UNDER 49 CFR PARTS 15 AND 1520. NO PART OF THIS RECORD MAY BE DISCLOSED TO PERSONS WITHOUT A "NEED TO KNOW" AS DEFINED IN CFR PARTS 15 AND 1520, EXCEPT WITH THE WRITTEN PERMISSION OF THE ADMINISTRATOR OF THE TRANSPORTATION SECURITY ADMINISTRATION OR THE SECRETARY OF TRANSPORTATION. UNAUTHORIZED RELEASE MAY RESULT IN CIVIL PENALTY OR OTHER ACTION. FOR U.S. GOVERNMENT AGENCIES, PUBLIC DISCLOSURE IS GOVERNED BY 5 U.S.C. 552 AND 49 CFR PARTS 15 AND 1520.


DRAWING SCALE IS NOT GUARANTEED. CTA ASSUMES NO RISK OF LIABILITY FOR ERRORS CAUSED, DIRECTLY OR INDIRECTLY, BY SCALING OF THIS DRAWING.

RED LINE EXTENSION PRELIMINARY ENGINEERING



IN C	HARGE	PP
APPF	ROVED BY	PP
CHEC	CKED BY	DPS
DESI	GNED BY	DPS
DRAV	VN BY	CRH
PROJ	JECT NO	2014-0017.05
FILE	NAME	FILE NAME
MARK	DATE	DESCRIPTION
LOCATION IDENTIFIER: DRXROW		

PLAN AND PROFILE





LEGEND

STATION

SUBSTATION

YARD AND SHOP

PARKING LOT

PARKING MITIGATION

WETLAND

GENERAL NOTES

1. THESE DRAWINGS ARE NOT FOR CONSTRUCTION NOR SHOW A FULLY APPROVED DESIGN. THE INTENT IS TO SHOW PROGRESS OF DESIGN THROUGH MAY 21, 2021.



200 S. WACKER DR.
SUITE 1400
CHICAGO, IL 60606
TEL: 312-777-2900

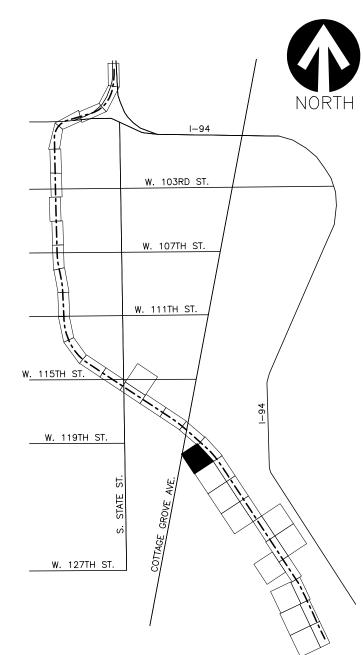


SENSITIVE SECURITY INFORMATION

WARNING: THIS RECORD CONTAINS SENSITIVE SECURITY INFORMATION THAT IS CONTROLLED UNDER 49 CFR PARTS 15 AND 1520. NO PART OF THIS RECORD MAY BE DISCLOSED TO PERSONS WITHOUT A "NEED TO KNOW" AS DEFINED IN CFR PARTS 15 AND 1520, EXCEPT WITH THE WRITTEN PERMISSION OF THE ADMINISTRATOR OF THE TRANSPORTATION SECURITY ADMINISTRATION OR THE SECRETARY OF TRANSPORTATION. UNAUTHORIZED RELEASE MAY RESULT IN CIVIL PENALTY OR OTHER ACTION. FOR U.S. GOVERNMENT AGENCIES, PUBLIC DISCLOSURE IS GOVERNED BY 5 U.S.C. 552 AND 49 CFR PARTS 15 AND 1520.

DRAWING SCALE IS NOT GUARANTEED.
CTA ASSUMES NO RISK OF LIABILITY FOR
ERRORS CAUSED, DIRECTLY OR INDIRECTLY,
BY SCALING OF THIS DRAWING.

RED LINE EXTENSION PRELIMINARY ENGINEERING



IN C	HARGE	PP
APPR	OVED BY	PP
CHEC	KED BY	DPS
DESIG	GNED BY	DPS
DRAW	/N BY	CRH
PROJ	ECT NO	2014-0017.05
FILE	NAME	FILE NAME
MARK	DATE	DESCRIPTION
LOCA	ATION IDE	NTIFIER: DRXROW

PLAN AND PROFILE

SEE SHEET CT-1022



LEGEND

STATION

SUBSTATION

YARD AND SHOP

PARKING LOT

PARKING MITIGATION

WETLAND

GENERAL NOTES

THESE DRAWINGS ARE NOT FOR CONSTRUCTION NOR SHOW A FULLY APPROVED DESIGN. THE INTENT IS TO SHOW PROGRESS OF DESIGN THROUGH MAY 21, 2021.

CONSTRUCTION

200 S. WACKER DR.
SUITE 1400
CHICAGO, IL 60606
TEL: 312-777-2900




SENSITIVE SECURITY INFORMATION

WARNING: THIS RECORD CONTAINS SENSITIVE SECURITY INFORMATION THAT IS CONTROLLED UNDER 49 CFR PARTS 15 AND 1520. NO PART OF THIS RECORD MAY BE DISCLOSED TO PERSONS WITHOUT A "NEED TO KNOW" AS DEFINED IN CFR PARTS 15 AND 1520, EXCEPT WITH THE WRITTEN PERMISSION OF THE ADMINISTRATION OF THE TRANSPORTATION SECURITY ADMINISTRATION OR THE SECRETARY OF TRANSPORTATION. UNAUTHORIZED RELEASE MAY RESULT IN CIVIL PENALTY OR OTHER ACTION. FOR U.S. GOVERNMENT AGENCIES, PUBLIC DISCLOSURE IS GOVERNED BY 5 U.S.C. 552 AND 49 CFR PARTS 15 AND 1520.

DRAWING SCALE IS NOT GUARANTEED.
CTA ASSUMES NO RISK OF LIABILITY FOR
ERRORS CAUSED, DIRECTLY OR INDIRECTLY,
BY SCALING OF THIS DRAWING.

RED LINE EXTENSION PRELIMINARY ENGINEERING



PLAN AND PROFILE

CT-1033

W. 103RD ST.

W. 107TH ST.

W. 111TH ST.

W. 1127TH ST.

XXKOW_CI-1033_new.dg

.. 0

CONSTRUCTION

200 S. WACKER DR.
SUITE 1400
CHICAGO, IL 60606
TEL: 312-777-2900

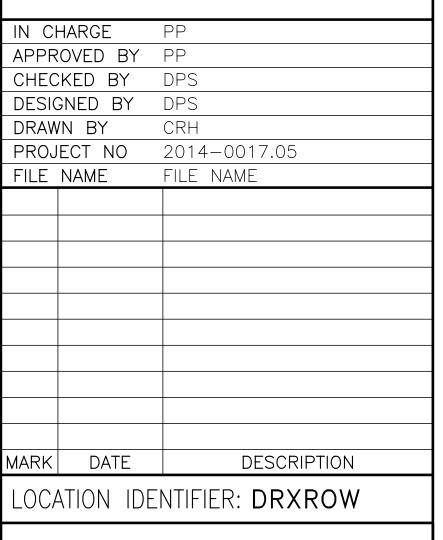
CHICAGO TRANSIT AUTHORITY ENGINEERING

SENSITIVE SECURITY INFORMATION

WARNING: THIS RECORD CONTAINS SENSITIVE SECURITY INFORMATION THAT IS CONTROLLED UNDER 49 CFR PARTS 15 AND 1520. NO PART OF THIS RECORD MAY BE DISCLOSED TO PERSONS WITHOUT A "NEED TO KNOW" AS DEFINED IN CFR PARTS 15 AND 1520, EXCEPT WITH THE WRITTEN PERMISSION OF THE ADMINISTRATOR OF THE TRANSPORTATION SECURITY ADMINISTRATION OR THE SECRETARY OF TRANSPORTATION. UNAUTHORIZED RELEASE MAY RESULT IN CIVIL PENALTY OR OTHER ACTION. FOR U.S. GOVERNMENT AGENCIES, PUBLIC DISCLOSURE IS GOVERNED BY 5 U.S.C. 552 AND 49 CFR PARTS 15 AND 1520.

DRAWING SCALE IS NOT GUARANTEED.
CTA ASSUMES NO RISK OF LIABILITY FOR
ERRORS CAUSED, DIRECTLY OR INDIRECTLY,
BY SCALING OF THIS DRAWING.

RED LINE EXTENSION PRELIMINARY ENGINEERING



PLAN AND PROFILE





LEGEND

STATION

SUBSTATION

YARD AND SHOP

PARKING LOT

PARKING MITIGATION

WETLAND

GENERAL NOTES

W. 119TH ST.

W. 127TH ST.

1. THESE DRAWINGS ARE NOT FOR CONSTRUCTION NOR SHOW A FULLY APPROVED DESIGN. THE INTENT IS TO SHOW PROGRESS OF DESIGN THROUGH MAY 21, 2021.



CONSTRUCTION

TY:LININTERNATIONAL

200 S. W-CKER DR. SUITE 1400 CHIC-GO, IL 60606

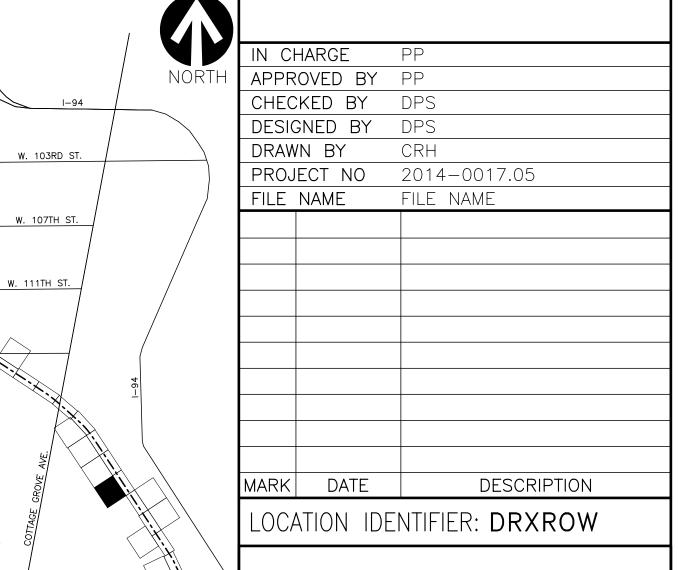
TEL: 312-777-2900

SENSITIVE SECURITY INFORMATION

WARNING: THIS RECORD CONTAINS SENSITIVE SECURITY INFORMATION THAT IS CONTROLLED UNDER 49 CFR PARTS 15 AND 1520. NO PART OF THIS RECORD MAY BE DISCLOSED TO PERSONS WITHOUT A "NEED TO KNOW" AS DEFINED IN CFR PARTS 15 AND 1520, EXCEPT WITH THE WRITTEN PERMISSION OF THE ADMINISTRATOR OF THE TRANSPORTATION SECURITY ADMINISTRATION OR THE SECRETARY OF TRANSPORTATION. UNAUTHORIZED RELEASE MAY RESULT IN CIVIL PENALTY OR OTHER ACTION. FOR U.S. GOVERNMENT AGENCIES, PUBLIC DISCLOSURE IS GOVERNED BY 5 U.S.C. 552 AND 49 CFR PARTS 15 AND 1520.

DRAWING SCALE IS NOT GUARANTEED.
CTA ASSUMES NO RISK OF LIABILITY FOR
ERRORS CAUSED, DIRECTLY OR INDIRECTLY,
BY SCALING OF THIS DRAWING.

RED LINE EXTENSION PRELIMINARY ENGINEERING



PLAN AND PROFILE





LEGEND

STATION

SUBSTATION

YARD AND SHOP


PARKING LOT

PARKING MITIGATION

WETLAND

GENERAL NOTES

1. THESE DRAWINGS ARE NOT FOR CONSTRUCTION NOR SHOW A FULLY APPROVED DESIGN. THE INTENT IS TO SHOW PROGRESS OF DESIGN THROUGH MAY 21, 2021.



TYLININTERNATIONAL 200 S. WACKER DR. SUITE 1400 CHICAGO, IL 60606 TEL: 312-777-2900

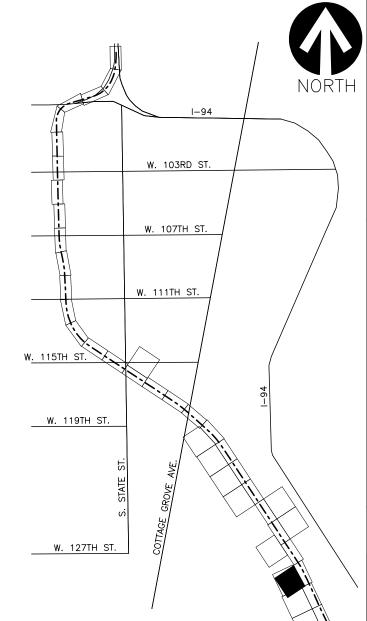


SENSITIVE SECURITY INFORMATION

WARNING: THIS RECORD CONTAINS SENSITIVE SECURITY INFORMATION THAT IS CONTROLLED UNDER 49 CFR PARTS 15 AND 1520. NO PART OF THIS RECORD MAY BE DISCLOSED TO PERSONS WITHOUT A "NEED TO KNOW" AS DEFINED IN CFR PARTS 15 AND 1520, EXCEPT WITH THE WRITTEN PERMISSION OF THE ADMINISTRATOR OF THE TRANSPORTATION SECURITY ADMINISTRATION OR THE SECRETARY OF TRANSPORTATION. UNAUTHORIZED RELEASE MAY RESULT IN CIVIL PENALTY OR OTHER ACTION. FOR U.S. GOVERNMENT AGENCIES, PUBLIC DISCLOSURE IS GOVERNED BY 5 U.S.C. 552 AND 49 CFR PARTS 15 AND 1520.


DRAWING SCALE IS NOT GUARANTEED.
CTA ASSUMES NO RISK OF LIABILITY FOR ERRORS CAUSED, DIRECTLY OR INDIRECTLY, BY SCALING OF THIS DRAWING.

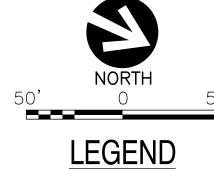
RED LINE EXTENSION PRELIMINARY ENGINEERING



IN CHARGE	PP	
APPROVED BY	' PP	
CHECKED BY	DPS	
DESIGNED BY	DPS	
DRAWN BY	CRH	
PROJECT NO	2014-0017.05	
FILE NAME	FILE NAME	
MARK DATE	DESCRIPTION	
LOCATION IDENTIFIER: DRXROW		

PLAN AND PROFILE





STATION

SUBSTATION

YARD AND SHOP


PARKING LOT

PARKING MITIGATION

WETLAND

GENERAL NOTES

- THESE DRAWINGS ARE NOT FOR CONSTRUCTION NOR SHOW A FULLY APPROVED DESIGN. THE INTENT IS TO SHOW PROGRESS OF DESIGN THROUGH MAY 21, 2021.
- CTA WILL CONTINUE TO COORDINATE WITH TCA HEALTH TO MAINTAIN ACCESS TO THE TCA HEALTH PARKING LOT AND REPLACE PARKING SPACE IMPACTS, IF ANY, AT A RATIO OF 1 TO 1 IN THE FINAL DESIGN OF THE RLE PROJECT.



TYLININTERNATIONAL 200 S. WACKER DR. SUITE 1400 CHICAGO, IL 60606 TEL: 312-777-2900

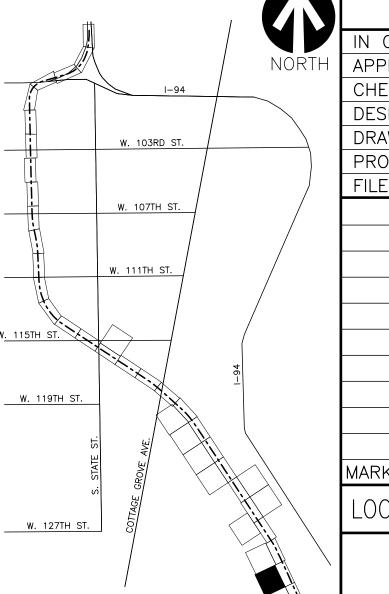


SENSITIVE SECURITY INFORMATION

WARNING: THIS RECORD CONTAINS SENSITIVE SECURITY INFORMATION THAT IS CONTROLLED UNDER 49 CFR PARTS 15 AND 1520. NO PART OF THIS RECORD MAY BE DISCLOSED TO PERSONS WITHOUT A "NEED TO KNOW" AS DEFINED IN CFR PARTS 15 AND 1520, EXCEPT WITH THE WRITTEN PERMISSION OF THE ADMINISTRATOR OF THE TRANSPORTATION SECURITY ADMINISTRATION OR THE SECRETARY OF TRANSPORTATION. UNAUTHORIZED RELEASE MAY RESULT IN CIVIL PENALTY OR OTHER ACTION. FOR U.S. GOVERNMENT AGENCIES, PUBLIC DISCLOSURE IS GOVERNED BY 5 U.S.C. 552 AND 49 CFR PARTS 15 AND 1520.


DRAWING SCALE IS NOT GUARANTEED. CTA ASSUMES NO RISK OF LIABILITY FOR ERRORS CAUSED, DIRECTLY OR INDIRECTLY, BY SCALING OF THIS DRAWING.

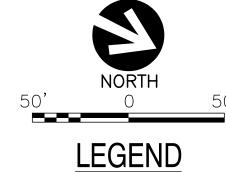
RED LINE EXTENSION PRELIMINARY ENGINEERING



IN CHARGE	PP
APPROVED BY	PP
CHECKED BY	DPS
DESIGNED BY	DPS
DRAWN BY	CRH
PROJECT NO	2014-0017.05
FILE NAME	FILE NAME
MARK DATE	DESCRIPTION
LOCATION ID	ENTIFIER: DRXROW

PLAN AND PROFILE





STATION

SUBSTATION

YARD AND SHOP

PARKING LOT

PARKING MITIGATION

WETLAND

GENERAL NOTES

1. THESE DRAWINGS ARE NOT FOR CONSTRUCTION NOR SHOW A FULLY APPROVED DESIGN. THE INTENT IS TO SHOW PROGRESS OF DESIGN THROUGH MAY 21, 2021.

CHICAGO TRANSIT AUTHORITY

TY:LININTERNATIONAL

200 S. WACKER DR. SUITE 1400 CHICAGO, IL 60606

TEL: 312-777-2900

SENSITIVE SECURITY INFORMATION

ENGINEERING

WARNING: THIS RECORD CONTAINS SENSITIVE SECURITY INFORMATION THAT IS CONTROLLED UNDER 49 CFR PARTS 15 AND 1520. NO PART OF THIS RECORD MAY BE DISCLOSED TO PERSONS WITHOUT A "NEED TO KNOW" AS DEFINED IN CFR PARTS 15 AND 1520, EXCEPT WITH THE WRITTEN PERMISSION OF THE ADMINISTRATION OF THE TRANSPORTATION SECURITY ADMINISTRATION OR THE SECRETARY OF TRANSPORTATION. UNAUTHORIZED RELEASE MAY RESULT IN CIVIL PENALTY OR OTHER ACTION. FOR U.S. GOVERNMENT AGENCIES, PUBLIC DISCLOSURE IS GOVERNED BY 5 U.S.C. 552 AND 49 CFR PARTS 15 AND 1520.

DRAWING SCALE IS NOT GUARANTEED. CTA ASSUMES NO RISK OF LIABILITY FOR ERRORS CAUSED, DIRECTLY OR INDIRECTLY, BY SCALING OF THIS DRAWING.

RED LINE EXTENSION PRELIMINARY ENGINEERING

IN CHARGE APPROVED BY PP CHECKED BY DPS DESIGNED BY DPS DRAWN BY 2014-0017.05 PROJECT NO FILE NAME FILE NAME W. 107TH ST. W. 111TH ST. MARK DATE DESCRIPTION LOCATION IDENTIFIER: DRXROW

PLAN AND PROFILE

CT-1038

W. 119TH ST. W. 127TH ST.

MATCHLINE N-N SEE SHEET CT-1025





LEGEND

STATION

SUBSTATION

YARD AND SHOP

PARKING LOT

PARKING MITIGATION

WETLAND

GENERAL NOTES

1. THESE DRAWINGS ARE NOT FOR CONSTRUCTION NOR SHOW A FULLY APPROVED DESIGN. THE INTENT IS TO SHOW PROGRESS OF DESIGN THROUGH MAY 21, 2021.



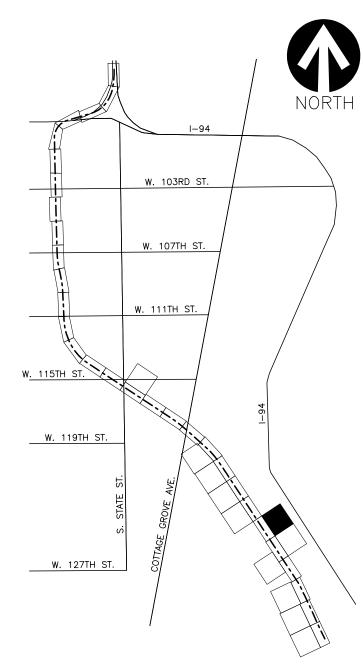
TY:LININTERNATIONAL 200 S. W-CKER DR. SUITE 1400 CHIC-GO, IL 60606 TEL: 312-777-2900



SENSITIVE SECURITY INFORMATION

DRAWING SCALE IS NOT GUARANTEED.
CTA ASSUMES NO RISK OF LIABILITY FOR ERRORS CAUSED, DIRECTLY OR INDIRECTLY, BY SCALING OF THIS DRAWING.


RED LINE EXTENSION PRELIMINARY ENGINEERING



IN CHARGE	PP
APPROVED BY	PP
CHECKED BY	DPS
DESIGNED BY	DPS
DRAWN BY	CRH
PROJECT NO	2014-0017.05
FILE NAME	FILE NAME
MARK DATE	DESCRIPTION
LOCATION IDE	NTIFIER: DRXROW

PLAN AND PROFILE

MATCHLINE 0-0 SEE SHEET CT-1026





LEGEND

STATION

SUBSTATION

YARD AND SHOP

PARKING LOT

PARKING MITIGATION

WETLAND

GENERAL NOTES

1. THESE DRAWINGS ARE NOT FOR CONSTRUCTION NOR SHOW A FULLY APPROVED DESIGN. THE INTENT IS TO SHOW PROGRESS OF DESIGN THROUGH MAY 21, 2021.

CHICAGO TRANSIT AUTHORITY
AUTHORITY
ENGINEERING

SENSITIVE SECURITY INFORMATION

WARNING: THIS RECORD CONTAINS SENSITIVE SECURITY INFORMATION THAT IS CONTROLLED INDICED AND 1520 AND 1

CONSTRUCTION

TYLININTERNATIONAL

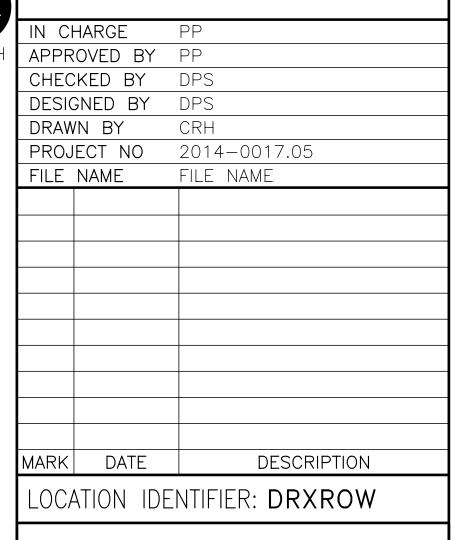
200 S. W-CKER DR. SUITE 1400 CHIC-GO, IL 60606

TEL: 312-777-2900

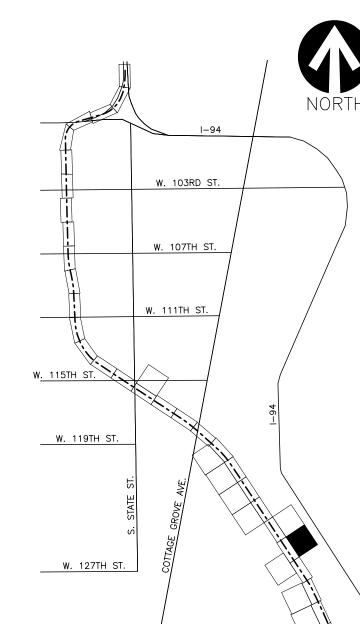
WARNING: THIS RECORD CONTROLLED UNDER 49 CFR PARTS 15 AND 1520. NO PART OF THIS RECORD MAY BE DISCLOSED TO PERSONS WITHOUT A "NEED TO KNOW" AS DEFINED IN CFR PARTS 15 AND 1520, EXCEPT WITH THE WRITTEN PERMISSION OF THE ADMINISTRATION OF THE TRANSPORTATION SECURITY ADMINISTRATION OR THE SECRETARY OF TRANSPORTATION. UNAUTHORIZED RELEASE MAY RESULT IN CIVIL PENALTY OR OTHER ACTION. FOR U.S. GOVERNMENT AGENCIES, PUBLIC DISCLOSURE IS GOVERNED BY 5 U.S.C. 552 AND 49 CFR PARTS 15 AND 1520.

DRAWING SCALE IS NOT GUARANTEED.
CTA ASSUMES NO RISK OF LIABILITY FOR
ERRORS CAUSED, DIRECTLY OR INDIRECTLY,
BY SCALING OF THIS DRAWING.

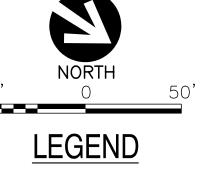
RED LINE EXTENSION PRELIMINARY ENGINEERING



PLAN AND PROFILE







STATION

SUBSTATION

YARD AND SHOP


PARKING LOT

PARKING MITIGATION

WETLAND

GENERAL NOTES

1. THESE DRAWINGS ARE NOT FOR CONSTRUCTION NOR SHOW A FULLY APPROVED DESIGN. THE INTENT IS TO SHOW PROGRESS OF DESIGN THROUGH MAY 21, 2021.



TYLININTERNATIONAL
200 S. W-CKER DR.
SUITE 1400
CHIC-GO, IL 60606
TEL: 312-777-2900

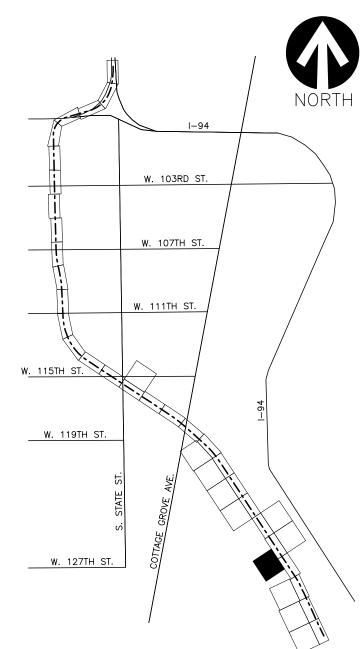


SENSITIVE SECURITY INFORMATION

WARNING: THIS RECORD CONTAINS SENSITIVE SECURITY INFORMATION THAT IS CONTROLLED UNDER 49 CFR PARTS 15 AND 1520. NO PART OF THIS RECORD MAY BE DISCLOSED TO PERSONS WITHOUT A "NEED TO KNOW" AS DEFINED IN CFR PARTS 15 AND 1520, EXCEPT WITH THE WRITTEN PERMISSION OF THE ADMINISTRATOR OF THE TRANSPORTATION SECURITY ADMINISTRATION OR THE SECRETARY OF TRANSPORTATION. UNAUTHORIZED RELEASE MAY RESULT IN CIVIL PENALTY OR OTHER ACTION. FOR U.S. GOVERNMENT AGENCIES, PUBLIC DISCLOSURE IS GOVERNED BY 5 U.S.C. 552 AND 49 CFR PARTS 15 AND 1520.

DRAWING SCALE IS NOT GUARANTEED.
CTA ASSUMES NO RISK OF LIABILITY FOR
ERRORS CAUSED, DIRECTLY OR INDIRECTLY,
BY SCALING OF THIS DRAWING.

RED LINE EXTENSION PRELIMINARY ENGINEERING



IN C	HARGE	PP
APPR	OVED BY	PP
CHEC	KED BY	DPS
DESIG	SNED BY	DPS
DRAW	'N BY	CRH
PROJ	ECT NO	2014-0017.05
FILE	NAME	FILE NAME
MARK	DATE	DESCRIPTION
LOCA	ATION IDE	NTIFIER: DRXROW

PLAN AND PROFILE